Lewis County, Washington Shoreline Master Program

Map 17C - WDFW PHS

Figure: Centralia

Date: 6/3/2014

Bald Eagle Nest and Communal Roost Buffer

Cavity-nesting Ducks

Elk

Oak Woodland

Waterfowl Concentrations

Mule And Black-tailed Deer

Harlequin Duck

Roosevelt Elk

SMA Rivers & --- Streams

SMA Lakes

Highways

SMA Jurisdiction

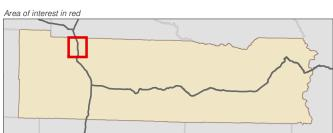
City

UGA



1:38,000





Data: Lewis County, USFWS NWI, FEMA, WA DNR, WSDOT, NRCS NAIP

Shoreline jurisdiction boundaries depicted on this map are approximate. They have not been formally delineated or surveyed and are intended for planning purposes only. Additional site-specific evaluation may be needed to confirm/verify information shown on

Lewis County Coalition

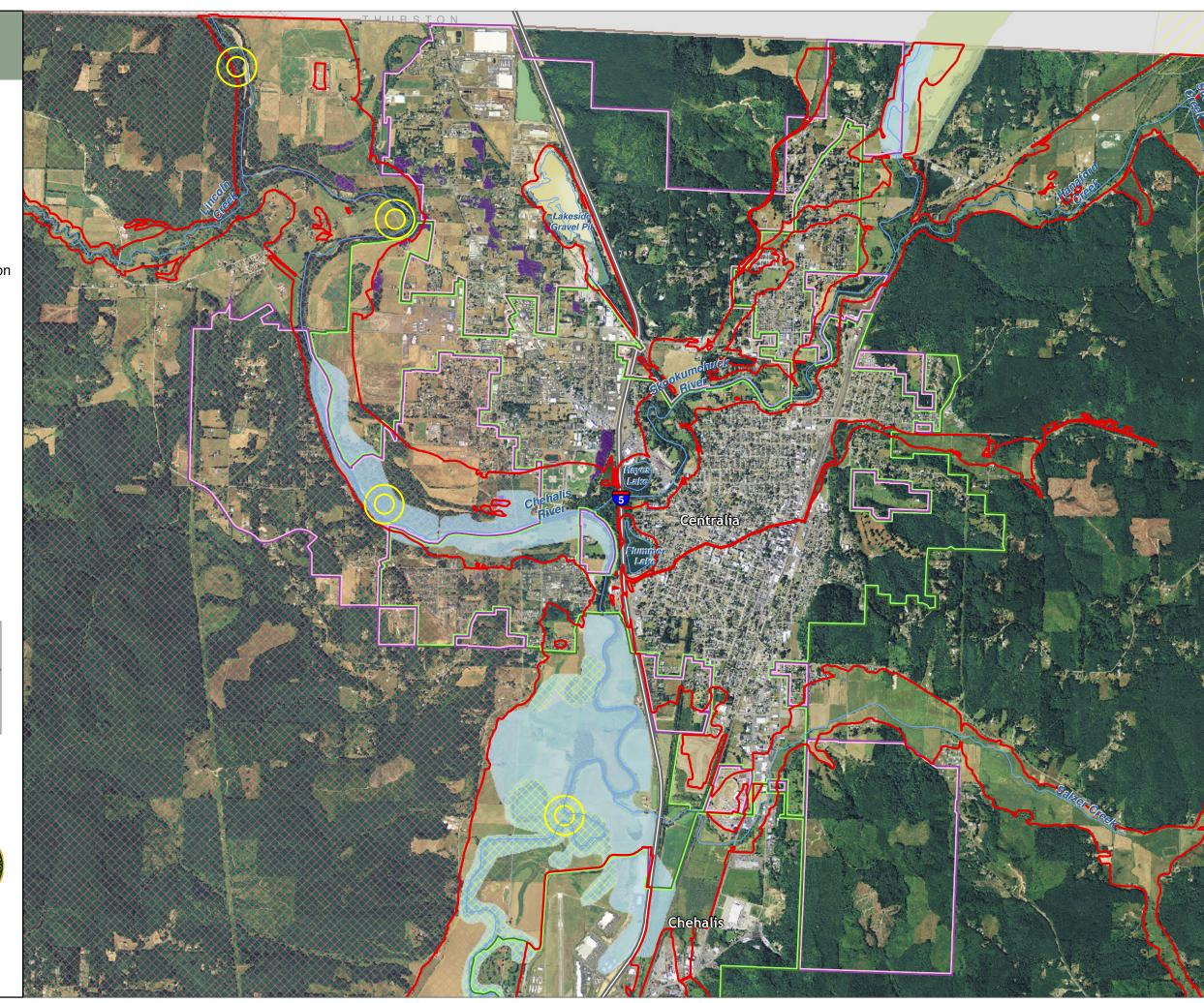












Lewis County, Washington Shoreline Master Program

Map 17C - WDFW PHS

Figure: Chehalis

Bald Eagle Nest and Communal Roost Buffer

Cavity-nesting Ducks

Elk

Oak Woodland

Waterfowl Concentrations

Mule And Black-tailed Deer

Harlequin Duck

Roosevelt Elk

SMA Rivers & --- Streams

SMA Lakes

Highways

SMA Jurisdiction

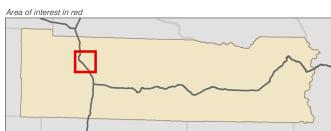
City

UGA



1:39,000





Data: Lewis County, USFWS NWI, FEMA, WA DNR, WSDOT, NRCS NAIP

Shoreline jurisdiction boundaries depicted on this map are approximate. They have not been formally delineated or surveyed and are intended for planning purposes only. Additional site-specific evaluation may be needed to confirm/verify information shown on

Lewis County Coalition

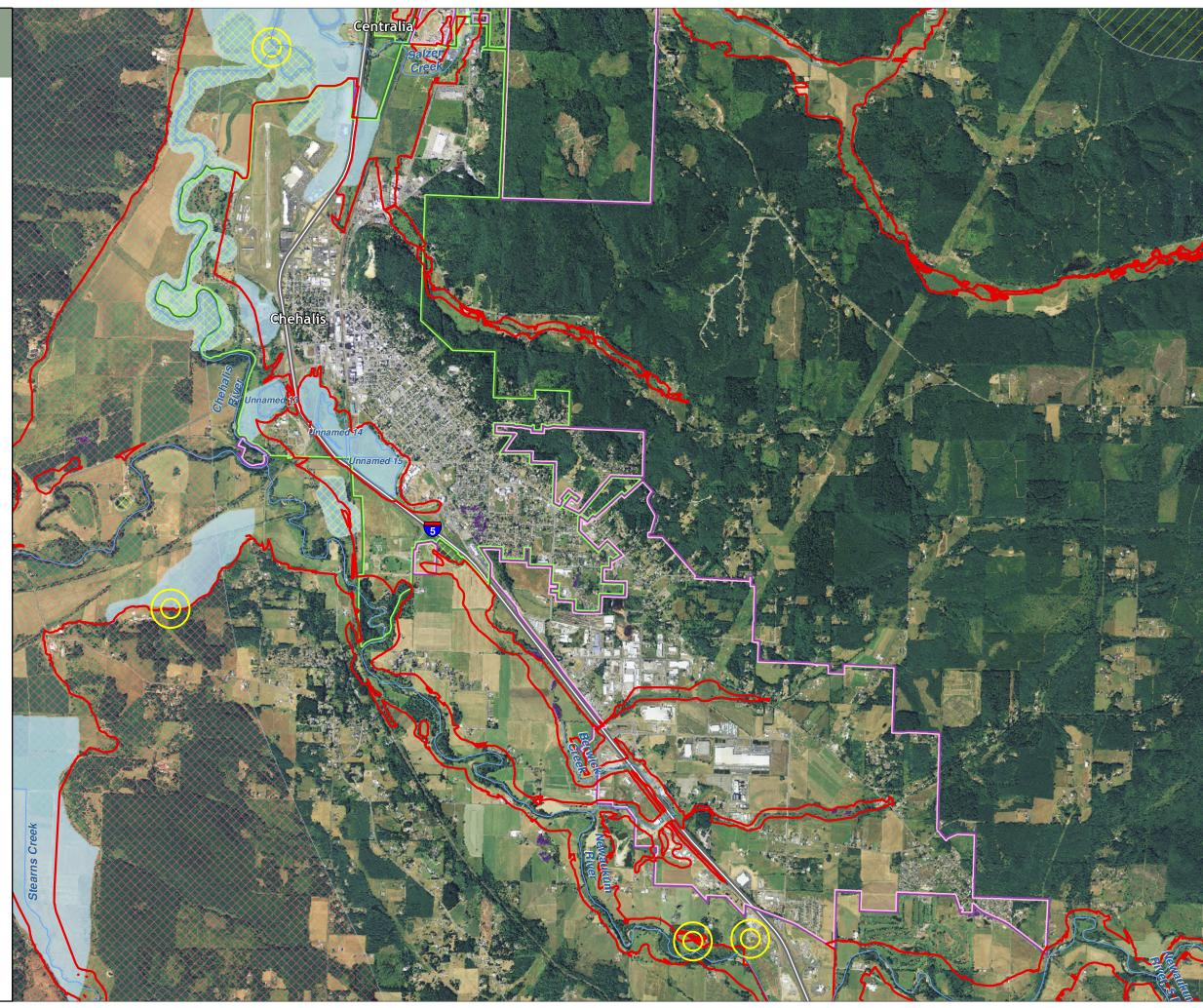












Lewis County, Washington Shoreline Master Program

Map 17C - WDFW PHS

Figure: Winlock
Date: 6/3/2014

Bald Eagle Nest and Communal Roost Buffer

Cavity-nesting Ducks

Elk

Oak Woodland

Waterfowl Concentrations

Mule And Black-tailed Deer

Harlequin Duck

Roosevelt Elk

SMA Rivers & --- Streams

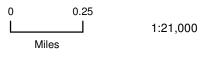
SMA Lakes

Highways

SMA Jurisdiction

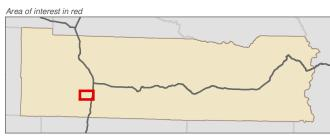
City

UGA









Data: Lewis County, USFWS NWI, FEMA, WA DNR, WSDOT, NRCS NAIP

Shoreline jurisdiction boundaries depicted on this map are approximate. They have not been formally delineated or surveyed and are intended for planning purposes only. Additional site-specific evaluation may be needed to confirm/verify information shown on

Lewis County Coalition













Lewis County, Washington **Shoreline Master Program** Map 17C - WDFW PHS Figure: Morton Date: 6/3/2014 SMA Rivers & Bald Eagle Nest and Communal Roost --- Streams Buffer SMA Lakes Cavity-nesting Ducks Highways Elk SMA Jurisdiction Oak Woodland

Waterfowl

Deer

Concentrations

Harlequin Duck

Roosevelt Elk

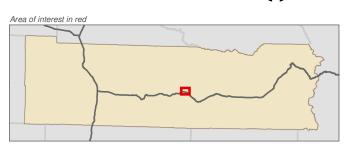
Mule And Black-tailed

1:13,000



City

UGA



Data: Lewis County, USFWS NWI, FEMA, WA DNR, WSDOT, NRCS NAIP

Shoreline jurisdiction boundaries depicted on this map are approximate. They have not been formally delineated or surveyed and are intended for planning purposes only. Additional site-specific evaluation may be needed to confirm/verify information shown on

Lewis County Coalition











