Map 21C - Water Quality 303(d) Listed Waterbodies

Figure: Centralia Date: 6/3/2014

303d Waterbodies by Category

Category 1

Category 2

Category 4a

Category 4b

Category 4c

Category 5

Highways

■ SMA Jurisdiction

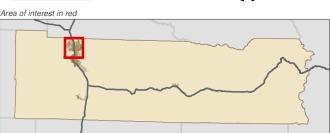
City

UGA

303d Categories:
Category 1: Meets tested standards
Category 2: Waters of concern
Category 4: Polluted waters that do not require a TMDL
4a: Approved TMDL control plan in place
4b: Approved pollution control plan in place
4c: Cause cannot be addressed through TMDL
Category 5: Polluted waters that require a TMDL

0.25 0.5 Miles





Data: Lewis County, USFWS NWI, FEMA, WA DNR, WSDOT, NRCS NAIP

Shoreline jurisdiction boundaries depicted on this map are approximate. They have not been formally delineated or surveyed and are intended for planning purposes only. Additional site-specific evaluation may be needed to confirm/verify information shown

Lewis County Coalition

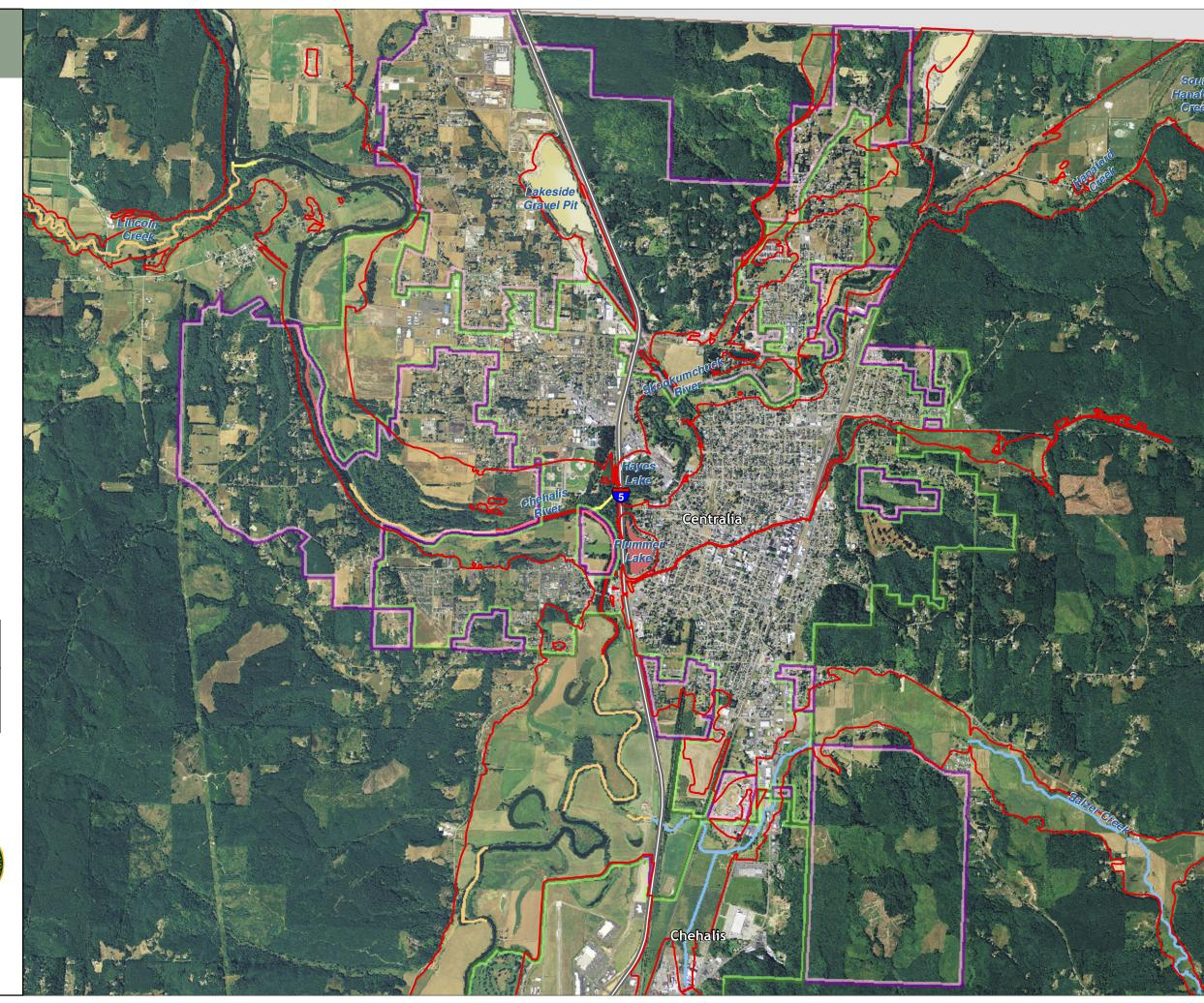












Map 21C - Water Quality 303(d) Listed Waterbodies

Figure: Chehalis Date: 6/3/2014

303d Waterbodies by Category

Category 1

Category 2

Category 4a

Category 4b

Category 4c

Category 5

Highways

☐ SMA Jurisdiction

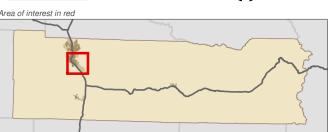
City

UGA

303d Categories:
Category 1: Meets tested standards
Category 2: Waters of concern
Category 4: Polluted waters that do not require a TMDL
4a: Approved TMDL control plan in place
4b: Approved pollution control plan in place
4c: Cause cannot be addressed through TMDL
Category 5: Polluted waters that require a TMDL

0.25 0.5 Miles





Data: Lewis County, USFWS NWI, FEMA, WA DNR, WSDOT, NRCS NAIP

Shoreline jurisdiction boundaries depicted on this map are approximate. They have not been formally delineated or surveyed and are intended for planning purposes only. Additional site-specific evaluation may be needed to confirm/verify information shown

Lewis County Coalition

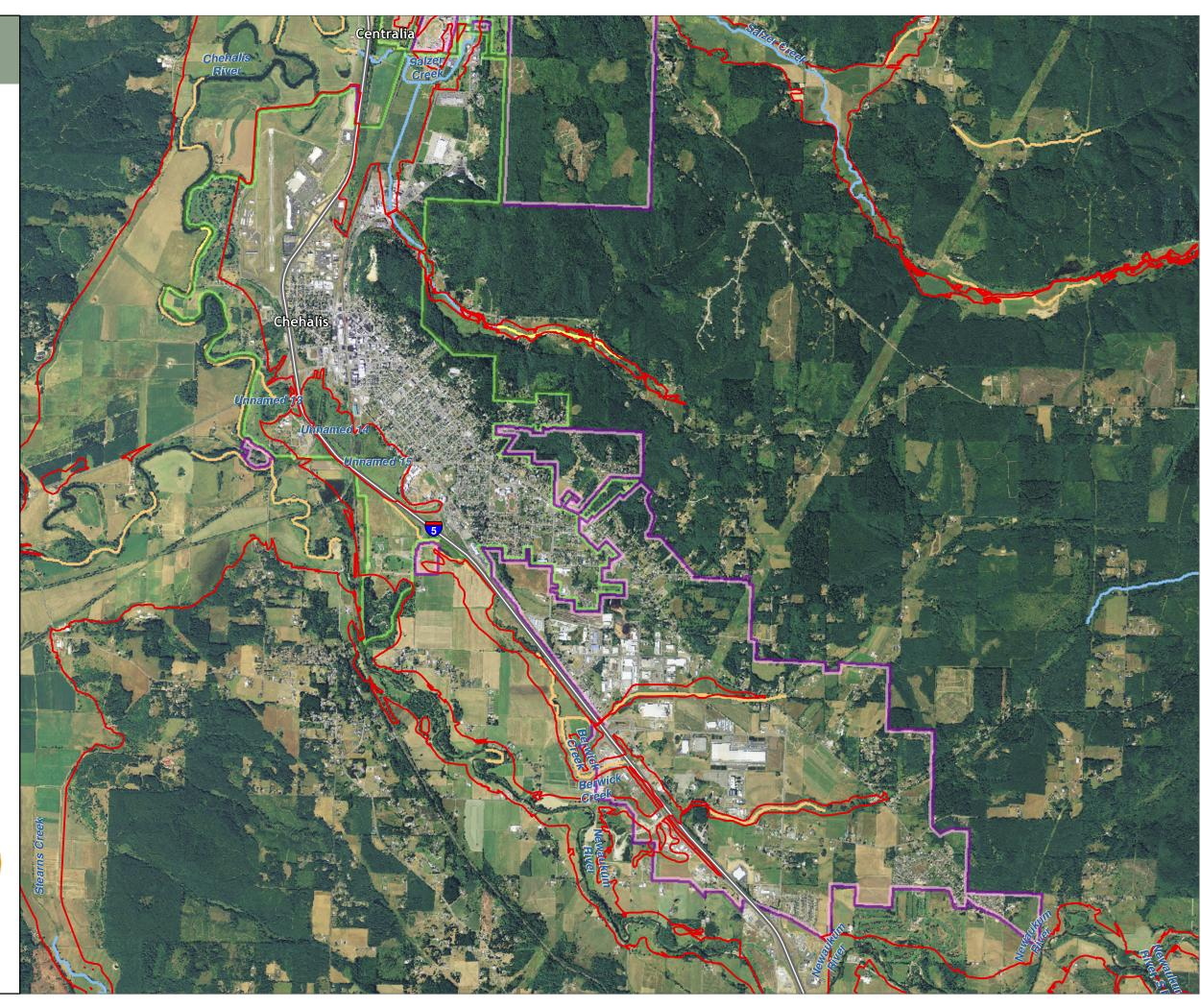












Map 21C - Water Quality 303(d) Listed Waterbodies

Figure: Morton

Date: 6/3/2014

303d Waterbodies by Category

Category 1

Category 2

Category 4a

Category 4b

Category 4c

Category 5

Highways

☐ SMA Jurisdiction

City

UGA

303d Categories: Category 1: Meets tested standards Category 2: Waters of concern

Category 4: Polluted waters that do not require a TMDL
4a: Approved TMDL control plan in place
4b: Approved pollution control plan in place
4c: Cause cannot be addressed through TMDL

Category 5: Polluted waters that require a TMDL

0 0.075 0.15 Miles





Data: Lewis County, USFWS NWI, FEMA, WA DNR, WSDOT, NRCS NAIP

Shoreline jurisdiction boundaries depicted on this map are approximate. They have not been formally delineated or surveyed and are intended for planning purposes only. Additional site-specific evaluation may be needed to confirm/verify information shown

Lewis County Coalition

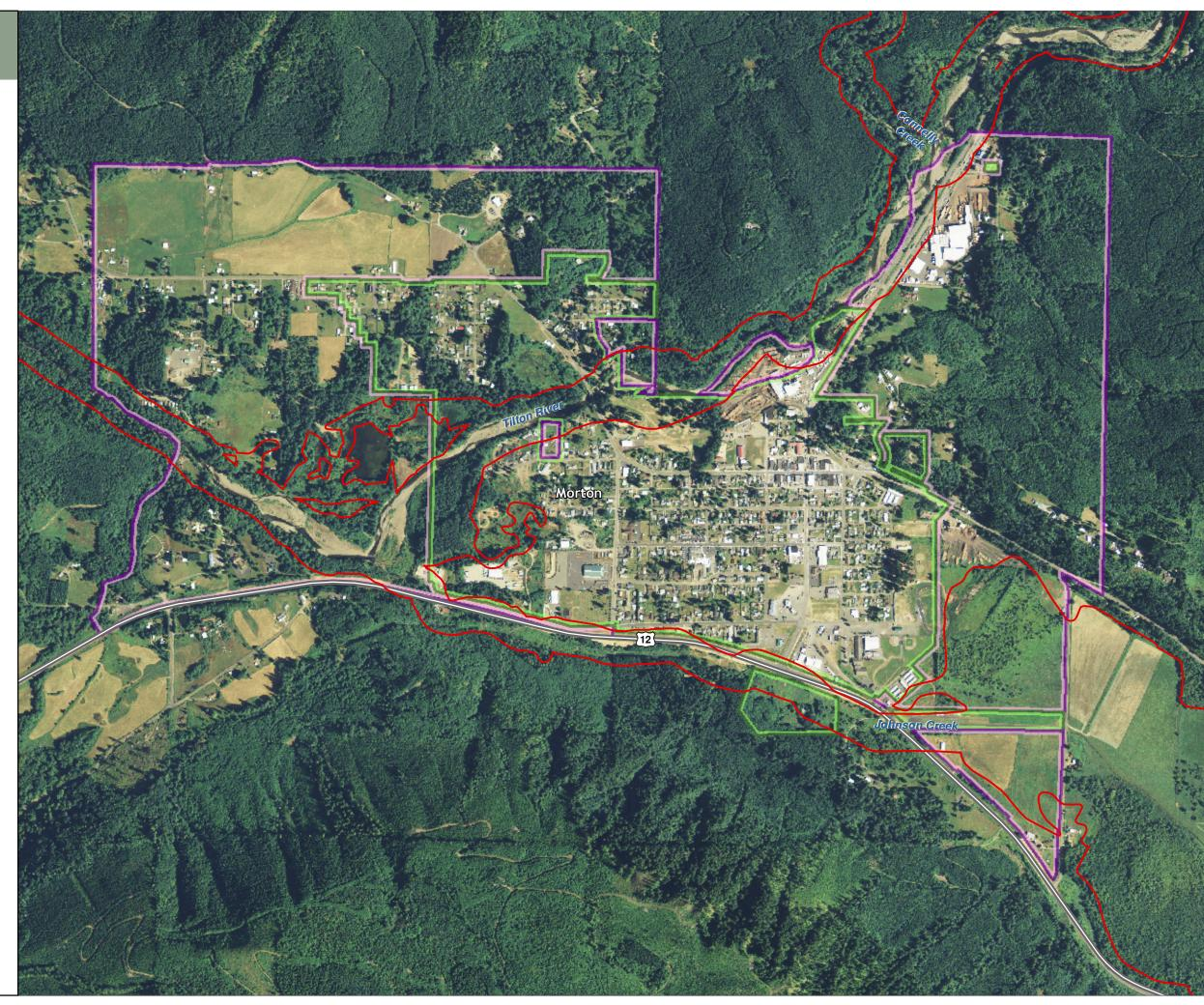












Map 21C - Water Quality 303(d) Listed Waterbodies

Figure: Winlock Date: 6/3/2014

303d Waterbodies by Category

Category 1

Category 2

Category 4a

Category 4b

Category 4c

Category 5

Highways

■ SMA Jurisdiction

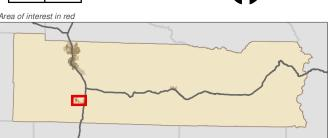
City

UGA

303d Categories:
Category 1: Meets tested standards
Category 2: Waters of concern
Category 4: Polluted waters that do not require a TMDL
4a: Approved TMDL control plan in place
4b: Approved pollution control plan in place
4c: Cause cannot be addressed through TMDL
Category 5: Polluted waters that require a TMDL

0 0.125 0.25 Miles





Data: Lewis County, USFWS NWI, FEMA, WA DNR, WSDOT, NRCS NAIP

Shoreline jurisdiction boundaries depicted on this map are approximate. They have not been formally delineated or surveyed and are intended for planning purposes only. Additional site-specific evaluation may be needed to confirm/verify information shown

Lewis County Coalition











