Cities of Aberdeen, Cosmopolis, and Hoquiam Shoreline Master Program Update

Cumulative Impacts Analysis and No Net Loss Report

Prepared by:





2200 Sixth Avenue, Suite 1100 Seattle, WA 98121

Ecology Grant No: G1400451



This report was funded in part through a grant from the Washington Department of Ecology.

REVISED DRAFT

June 30, 2015

This page intentionally left blank



TABLE OF CONTENTS

Tá	able of (Contents	i
Li	st of Fig	ures	ii
Li	st of Ta	bles	iii
Li	st of Ab	breviations	v
1	Intr	oduction	1
	1.01	DEPARTMENT OF ECOLOGY DIRECTION AND GUIDANCE	1
	1.02	RELATIONSHIP TO SEPA	7
	1.03	ASSUMPTIONS	7
	1.04	DOCUMENT ROADMAP	7
2	Exis	ting Conditions	9
	2.01	CITY OF ABERDEEN	9
	2.02	CITY OF COSMOPOLIS	29
	2.03	CITY OF HOQUIAM	33
3	Rea	sonably Foreseeable Development	47
	3.01	CITIES OF ABERDEEN, COSMOPOLIS, AND HOQUIAM SHORELINE MASTER PROGRAM	47
	3.02	CITY OF ABERDEEN	
	3.03	CITY OF COSMOPOLIS	65
	3.04	CITY OF HOQUIAM	69
4	Stat	e, Local, and Federal Regulations	77
	4.01	LOCAL PLANS AND REGULATIONS	77
	4.02	STATE REGULATIONS	79
	4.03	FEDERAL REGULATIONS	81
5	Net	Effect on Ecological Functions	84
	5.01	EFFECTS OF SMP PROVISIONS	84
	5.02	NET EFFECT	84
	5.03	UNANTICIPATED CUMULATIVE IMPACTS	85
	5.04	CONCLUSION	85
6	Con	clusions Regarding No Net Loss	87
7	Cun	nulative Impact Analysis Tables	89
8	Refe	erences	102

LIST OF FIGURES

Figure 1-1. Shoreline Master Program Process for Achieving the No-Net Loss Standard	2
Figure 1-2. Shoreline Reaches within the Jurisdictional Boundaries of the City of Aberdeen	
Figure 1-3. Shoreline Reaches within the Jurisdictional Boundaries of the City of Cosmopolis	5
Figure 1-4. Shoreline Reaches within the Jurisdictional Boundaries of the City of Hoquiam	θ
Figure 3-1. Shoreline Environment Designation Distribution - Aberdeen	48
Figure 3-2. Shoreline Environment Designation Distribution - Cosmopolis	48
Figure 3-3. Shoreline Environment Designation Distribution - Hoguiam	49



LIST OF TABLES

Table 2-1. Fish Species in the Aberdeen Lake Reach.	11
Table 2-2. Current Land Use Patterns for the Chehalis River – Aberdeen Reach	13
Table 2-3. Current Zoning Designations for the Chehalis River – Aberdeen Reach	14
Table 2-4. Fish Species in the Chehalis River - Aberdeen Reach	15
Table 2-5. Fish Species in the Fry Creek - Aberdeen Reach	
Table 2-6. Current Land Use Patterns for the Grays Harbor North Bank Reach	
Table 2-7. Grays Harbor North Bank Reach Shoreline Modifications	
Table 2-8. Fish Species in the Grays Harbor North Bank Reach	20
Table 2-9. Fish Species in the Grays Harbor South Bank Reach	
Table 2-10. Fish Species in the Wedekind Confluence Reach	
Table 2-11. Current Zoning Designations for the Wishkah River Reach.	
Table 2-12. Wishkah River Reach Shoreline Modifications.	
Table 2-13. Fish Species in the Wishkah River Reach.	28
Table 2-14. Current Zoning Designations for the Chehalis River - Cosmopolis Reach	
Table 2-15. Chehalis River – Cosmopolis Reach Shoreline Modifications.	
Table 2-16. Fish Species in the Chehalis River - Cosmopolis Reach	
Table 2-17. Current Zoning Designations for the Mill Creek Reach	
Table 2-18. Current Zoning Designations for the East Hoquiam River Reach	
Table 2-19. Fish Species in the East Hoquiam River Reach	35
Table 2-20. Fry Creek – Hoquiam Reach Shoreline Modifications	
Table 2-21. Fish Species in the Fry Creek - Hoquiam Reach.	
Table 2-22. Current Zoning Designations for the Grays Harbor Reach	
Table 2-23. Grays Harbor Reach Shoreline Modifications	
Table 2-24. Fish Species in the Grays Harbor Reach	
Table 2-25. Current Zoning Designations for the Hoquiam River Reach.	42
Table 2-26. Hoquiam River Reach Shoreline Modifications.	42
Table 2-27. Fish Species in the Grays Harbor Reach	
Table 2-28. Fish Species in the Little Hoquiam River Reach.	
Table 3-1. Vacant and Developed Parcels in the Charley Creek Reach.	55
Table 3-2. Vacant and Developed Parcels in the Chehalis River - Aberdeen Reach.	56
Table 3-3. Vacant and Developed Residential Parcels in the Chehalis River - Aberdeen Reach	
Table 3-4. Vacant and Developed Waterfront Development Parcels in the Chehalis River - Aberdeen Reach	
Table 3-5. Development Potential by Shoreline Environment Designation in the Chehalis River - Aberdeen Rea	
Table 3-6. Vacant and Developed Parcels in the Fry Creek - Aberdeen Reach	
Table 3-7. Vacant and Developed Parcels in the Grays Harbor North Bank Reach.	
Table 3-8. Vacant and Developed Commercial Parcels in the Grays Harbor North Bank Reach	
Table 3-9. Vacant and Developed Parcels in the Grays Harbor South Bank Reach	
Table 3-10. Vacant and Developed Residential Parcels in the Grays Harbor South Bank Reach	
Table 3-11. Development Potential by Shoreline Environment Designation in the Grays Harbor South Bank Re	
	62

Table 3-12. Vacant and Developed Parcels in the Wedekind Confluence Reach.	63
Table 3-13. Vacant and Developed Parcels in the Wishkah River Reach	63
Table 3-14. Vacant and Developed Residential Parcels in the Wishkah River Reach.	64
Table 3-15. Development Potential by Shoreline Environment Designation in the Wishkah River Reach	65
Table 3-16. Vacant and Developed Parcels in the Chehalis River - Cosmopolis Reach	66
Table 3-17. Vacant and Developed Commercial Parcels in the Chehalis River-Cosmopolis Reach	66
Table 3-18. Development Potential by Shoreline Environment Designation in the Chehalis River – Cosmopolis	
Reach.	
Table 3-19. Vacant and Developed Parcels in the Mill Creek Reach.	
Table 3-20. Vacant and Developed Parcels in the East Hoquiam River Reach	69
Table 3-21. Vacant and Developed Residential Parcels in the East Hoquiam River Reach	
Table 3-22. Vacant and Developed Parcels in the Grays Harbor Reach.	72
Table 3-23. Vacant and Developed Residential Parcels in the Grays Harbor Reach	72
Table 3-24. Development Potential by Shoreline Environment Designation in the Grays Harbor Reach	73
Table 3-25. Vacant and Developed Parcels in the Hoquiam River Reach	74
Table 3-26. Development Potential by Shoreline Environment Designation in the Hoquiam River Reach	75
Table 3-27. Vacant and Developed Parcels in the Little Hoquiam River Reach.	75
Table 3-28. Development Potential by Shoreline Environment Designation in the Little Hoquiam River Reach	76
Table 7-1. Cumulative Impacts to the Shoreline Environment – Nutrient/Pollutant Delivery and Removal	91
Table 7-2. Cumulative Impacts to the Shoreline Environment – Surface and Groundwater Flow	93
Table 7-3. Cumulative Impacts to the Shoreline Environment – Sediment Transport	94
Table 7-4. Cumulative Impacts to the Shoreline Environment – Habitat Biodiversity	95
Table 7-5. Shoreline Function Impacts Associated with Development or Agriculture and SMP Counter Measure	es .97
Table 7-6. Shoreline Function Impacts Associated with In-water and Overwater Structures or Shoreline	
Modifications and SMP Counter Measures	99
Table 7-7. Summary of Shoreline Master Program and Effects of Cumulative Impacts on Shoreline Functions	100

LIST OF ABBREVIATIONS

AMC – Aberdeen Municipal Code

BMP – Best Management Practices

CAO – Critical Areas Ordinance

Cities – Cities of Aberdeen, Cosmopolis, and Hoquiam

CMC – Cosmopolis Municipal Code

CMZ – Channel Migration Zone

CIA – Cumulative Impacts Analysis

Ecology – Washington State Department of Ecology

EPA – United States Environmental Protection Agency

ESA – Federal Endangered Species Act

FEMA – Federal Emergency Management Agency

FPA – Washington State Forest Practices Act (Chapter 76.09 RCW)

GHEMP – Grays Harbor Estuary Management Plan

HMC – Hoquiam Municipal Code

MA – Management Area

NMFS – National Marine Fisheries Service

OHWM – Ordinary High Water Mark

RCW – Revised Code of Washington

SEPA – State Environmental Policy Act (Chapter 43.21C RCW)

SIC – Shoreline Inventory and Characterization

SMA – Shoreline Management Act (Chapter 90.58 RCW)

SMP – Shoreline Master Program

State – State of Washington

USACE – United States Army Corps of Engineers

USFWS – United States Fish and Wildlife Service

WAC – Washington Administrative Code

WDFW – Washington State Department of Fish and Wildlife

WDNR – Washington State Department of Natural Resources

WSDOT – Washington State Department of Transportation

1 INTRODUCTION

1.01 DEPARTMENT OF ECOLOGY DIRECTION AND GUIDANCE

The Shoreline Management Act (SMA) rules in Chapter 173-26 of the Washington Administrative Code (WAC) require local shoreline master programs (SMPs) to include goals, policies, and regulations to ensure that SMP implementation will "achieve no net loss of ecological function" over the long term. The SMP Guidelines (WAC 173-26-186(8)(d)) state that:

"To ensure no net loss of ecological functions and protection of other shoreline functions and/or uses, master programs shall contain policies, programs, and regulations that address adverse cumulative impacts and fairly allocate the burden of addressing cumulative impacts."

The SMP Guidelines discuss the concept of net loss in more detail in WAC 173-26-201(2)(c). An SMP must contain goals, policies, and regulations that are designed to direct development activities and uses in a manner that will prevent degradation of ecological functions relative to the existing conditions.

The cities of Aberdeen, Hoquiam, and Cosmopolis (cities') updated SMP contains goals, policies, and regulations that prevent degradation of ecological functions relative to the existing conditions as documented in the *Shoreline Inventory and Characterization (SIC) Report* (Herrera and AHBL, 2014). For those projects that result in degradation of ecological functions, the required mitigation must return the resultant ecological function back to the baseline, as illustrated in Figure 1-1. In addition, the SMP must address adverse cumulative impacts and fairly allocate the burden of addressing cumulative impacts among development opportunities (WAC 173-26-186(8)(d)).

SMP updates: Achieving no net loss of ecological function

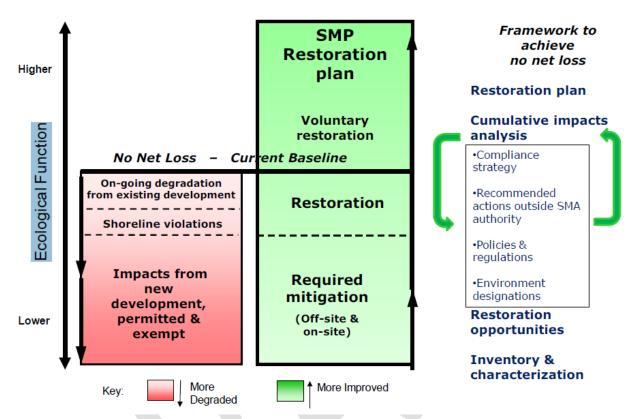


Figure 1-1. Shoreline Master Program Process for Achieving the No-Net Loss Standard. Source: Washington State Department of Ecology (Ecology) (2012)

The purpose of the *Cumulative Impacts Analysis* (CIA) is to ensure that implementation of the updated SMP for the cities, prepared by AHBL (2015), will not result in a net loss of shoreline ecological functions over the long term. Consistent with guidance from the Washington State Department of Ecology (Ecology), this CIA analyzes how the proposed SMP policies, regulations, and environment designations meet this requirement. This analysis includes only those impacts that would result from development and uses within the cities' shoreline jurisdiction, and that are subject to regulation under their SMP. Potential impacts of development outside the shoreline jurisdiction are not considered in this CIA.

The CIA forecasts the estimated impacts of development in shoreline areas, taking into account the SMP policies, programs, and regulations, as well as:

- Existing conditions that affect the shorelines and relevant natural processes. The SIC provides this existing condition, or baseline, information.
- Reasonably foreseeable future development and use of the shorelines that is likely to occur during the next 20 years or so, based on the proposed shoreline environment

designations, proposed land use density and bulk standards, and current shoreline development patterns.

 Beneficial effects of any established regulatory programs under other local, state, and federal laws, such as the federal Clean Water Act.

To be consistent with the SIC, this analysis organizes the shorelines by city. Combined, the cities have approximately 7,500 acres and 86 miles of shoreline associated with these stream, lake, and marine water bodies.

In accordance with Ecology guidance, the shoreline assessed in the SIC may contain a nested system of management areas (MAs) and reaches. However, since all of the cities' shorelines are associated with a single watershed, the lower Chehalis River, it is appropriate to consider the each city as a single MA. The MAs were broken down into reaches for the purposes of the SIC and CIA.

The cities were divided into the sixteen shoreline reaches shown in Figure 1-2, Figure 1-3, and Figure 1-4. The reaches are listed below by city, based on areas having similar physical and ecological characteristics, land use, and development patterns.

City of Aberdeen

- 1. Aberdeen Lake
- 2. Charley Creek
- 3. Chehalis River Aberdeen
- 4. Fry Creek Aberdeen
- 5. Grays Harbor North Bank
- 6. Grays Harbor South Bank
- 7. Newskah Creek
- 8. Wedekind Confluence
- 9. Wishkah River

City of Cosmopolis

- 10. Chehalis River Cosmopolis
- 11. Mill Creek

City of Hoquiam

- 12. East Hoquiam River
- 13. Fry Creek Hoquiam
- 14. Grays Harbor
- 15. Hoquiam River
- 16. Little Hoquiam River



Figure 1-2. Shoreline Reaches within the Jurisdictional Boundaries of the City of Aberdeen.



Figure 1-3. Shoreline Reaches within the Jurisdictional Boundaries of the City of Cosmopolis.

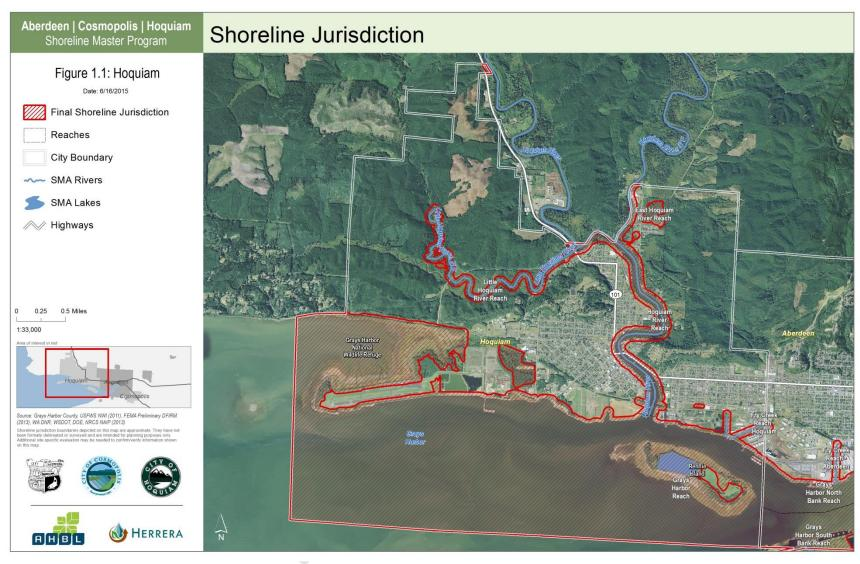


Figure 1-4. Shoreline Reaches within the Jurisdictional Boundaries of the City of Hoquiam.

1.02 RELATIONSHIP TO SEPA

The State Environmental Protection Act (SEPA) requires an assessment of environmental impacts. The CIA is a supplement to the nonproject environmental review done under SEPA and is intended to address cumulative rather than isolated or individual impacts that might not be considered otherwise as part of the environmental checklist.

The SEPA review process is intended to provide a list of possible environmental impacts that may occur because of a project (SEPA project review) or change in policy (SEPA nonproject review). This helps identify potential impacts that may need to be mitigated, conditioned, or this may result in the denial of a project or proposal. This CIA is intended to look at impacts as a whole based on whether or not multiple similar projects collectively result in gradual, but significant impacts. While SEPA looks at impacts by topic and the effects they may have as a whole for the project area, the CIA examines impacts that may result from multiple projects over time.

1.03 ASSUMPTIONS

The CIA considered foreseeable impacts over a 20-year planning horizon and examines how provisions of the revised SMP are likely to affect existing conditions documented in the SIC. In addition, site-specific impacts are expected to be addressed on a case-by-case basis during individual shoreline project reviews.

1.04 DOCUMENT ROADMAP

This CIA summarizes existing conditions in the sixteen shoreline reaches of the cities, including shoreline characteristics, land use, public access, shoreline modifications, and ecological functions. It summarizes the applicable policies and regulations in the SMP that will act together to ensure that no net loss of ecological function occurs in the shoreline jurisdiction. It identifies potential upland and in-water development opportunities within each reach.

Potential development opportunities were determined based on existing conditions, shoreline environment designations, zoning, and limiting environmental factors such as the presence of wetlands or channel migration zones (CMZs). This report details the potential impacts and risks to shoreline functions and processes, identifies anticipated development in each shoreline reach and how the SMP regulations would address this development, discusses how other local, state and federal regulations would address these potential impacts, and describes the net

effect on ecological functions and processes. Cumulative impacts tables are included in Chapter 7. The tables describe the relationship between ecological function, potential alteration, resources at risk, and proposed SMP regulations and non-regulatory measures designed to assure no net loss at a minimum.



2 EXISTING CONDITIONS

This chapter summarizes information presented in the SIC. For each shoreline reach, this chapter presents a summary of shoreline characteristics and uses, and describes ecological functions (habitat, water quantity, water quality) considered to be at risk.

2.01 CITY OF ABERDEEN

2.01.01 REACH 1 – ABERDEEN LAKE

The Aberdeen Lake Reach is approximately 114 acres in area. Land cover is comprised of 40 percent open water, 18 percent woody wetlands, 18 percent evergreen forest, seven percent emergent herbaceous wetlands, six percent developed open space, five percent low intensity development, four percent shrub/scrub, three percent deciduous forest, one percent barren land, and less than one percent of medium intensity development, herbaceous, and mixed forest. Thirty-nine percent (44 acres) of the Aberdeen Lake Reach is in public ownership.

A. Shoreline Characteristics

The Aberdeen Lake Reach is inland from the Grays Harbor and Chehalis River shorelines, and does not have the development intensity or pressure that is present in most other shoreline reaches throughout the city. The reach is influenced only by lowland rainfall.

B. Land Use

The primary land use within Aberdeen Lake Reach is the Lake Aberdeen Recreation Area, a 640-acre park. The park consists mostly of undeveloped forestlands but also includes 5 acres of land developed for recreational purposes.

The zoning designations from Aberdeen Municipal Code (AMC) Title 17 – Zoning is Industrial, reflecting the presence of the Aberdeen Lake Dam.

C. Existing Public Access

Lake Aberdeen includes one of the two public boat-launching facilities in the city, which allows non-motorized boats to access the 100-acre lake. The lake is used for swimming and fishing activities. The city has identified expansion opportunities for areas directly adjacent to the lake, which would allow for more public access to the lake. Long-term plans for Lake Aberdeen include adding tent camping areas and a native/interpretive trail around the lake.

D. Shoreline Modifications

The primary shoreline modification in this reach is the Aberdeen Lake Dam. Additionally, there is a public boat launching facility located at the lake, which is used to support non-motorized boating and other recreational activities that occur around the lake.

E. Ecological Functions

The Aberdeen Lake Reach scored the highest on the functional assessment out of all Aberdeen reaches, primarily due to good vegetative conditions along the shoreline, relatively low level of shoreline development, and good connectivity between habitats. There are areas of altered vegetation along the south shore associated with the dam, roads, parking areas, and the fish hatchery. Although it is an anthropogenic structure, the dam is the key physical feature responsible for the presence of the lake, its current character, and much of the function that it provides, particularly in terms of floodwater storage.

1. Geologically Hazardous Areas

Eighteen percent of the area within the Lake Aberdeen Reach is subject to moderate to high risk of liquefaction hazards based on the soil characteristics present throughout the reach. Nine percent of the reach is also subject to deep-seated landslide hazard zones based on the topography within and directly adjacent to the reach's boundary.

2. Flood Hazard Areas

The Aberdeen Lake Reach is mapped outside of the Federal Emergency Management Agency (FEMA) 100-year floodplain area.

3. Wetlands

Approximately 71 acres of identified wetlands exist within the Aberdeen Lake Reach, comprising 63 percent of the reach's total area.

4. Streams

No river or stream features within the Aberdeen Lake Reach qualify as an instream habitat area. The shorelines within this reach are more closely associated with lake's habitat and ecological processes.

5. Other Fish and Wildlife Habitat Conservation Areas

The following fish have been identified within the Aberdeen Lake Reach, with their associated habitat type and length of documented presence listed in Table 2-1 below:

Table 2-1. Fish Species in the Aberdeen Lake Reach.

Fish Species	Habitat Type	Documented Presence
Chinook Salmon	Presence/Migration	234 ft.
Coast Resident Cutthroat	Presence/Migration	2,925 ft.
Coho Salmon	Juvenile Rearing	176 ft.
Coho Salmon	Presence/Migration	6,058 ft.
Steelhead Trout	Presence/Migration	434 ft.
Steelhead Trout	Planted	5,628 ft.

Coastal resident trout use habitats in nearly all of the shoreline jurisdictions, and cutthroat trout are WDFW designated priority species due to their recreational value. Pacific lamprey (Entosphenus tridentate) is documented near the outfall of Lake Aberdeen, and are listed as a state priority species and federal species of concern.

Bald eagles are present throughout the cities' shorelines and have been observed perching on natural and human-made structures throughout the shoreline jurisdiction. Wood duck priority areas are mapped around Aberdeen Lake and the immediately surrounding area. There are approximately 76 acres of wood duck habitat located in this reach.

2.01.02 REACH 2 – CHARLEY CREEK

The Charley Creek Reach is approximately 17 acres in area. Land cover is comprised of 60 percent woody wetlands, 14 percent emergent herbaceous wetlands, nine percent medium intensity development, eight percent low intensity development, eight percent barren land, and three percent high intensity development. There are no publically owned lands within the Charley Creek Reach.

A. Shoreline Characteristics

The Charley Creek Reach is located south of Grays Harbor in Aberdeen and along the portion of Charley Creek that crosses into the city boundary. The north shoreline of the reach is more intensely developed than the southern shoreline, which is currently has no development.

B. Land Use

The Charley Creek Reach is zoned entirely Industrial. The northern portion of the reach contains industrial land uses, including an auto-wrecking yard.

C. Existing Public Access

There is no existing public access to shorelines in the Charley Creek Reach.

D. Shoreline Modifications

There are no visible or identified shoreline modifications present in the Charley Creek Reach.

E. Ecological Functions

The Charley Creek Reach scored high on the functional assessment, partly due to good vegetation and channel conditions, despite existing development and lack of vegetation in the northern portion of the reach. The NWI indicates only two percent wetland cover in the reach, although land cover data indicates significant amounts of woody wetland (scrubshrub and forested areas likely containing wetlands) comprising 59 percent of the reach. The northern portion of the reach is characterized by the wrecking yard and is an area identified as a potential restoration opportunity. Charley Creek channel migration is dominated by marine flooding events that extend throughout the lower reaches of the creek.

1. Geologically Hazardous Areas

The entirety Charley Creek Reach is subject to liquefaction hazards based on the soil characteristics: 85 percent of the area subject to moderate to high risk and the remaining 15 percent subject to very low to low risks. Nearly ten percent of the reach is also subject to deep-seated landslide hazard zones based on the topography within and directly adjacent to the reach's boundary. The entire extents of the reach are within the mapped Cascadia Scenario 1A seismic hazard area.

2. Flood Hazard Areas

Seventy-six percent of the Charley Creek Reach is within the 100-year floodplain.

3. Wetlands

Approximately 0.4 acres of identified wetlands exist within the Charley Creek Reach, comprising 2.3% of the reach's total area.

4. Streams

Instream priority habitats exist within the Charley Creek Reach, and serve as areas where a combination of physical, biological, and chemical processes and conditions interact to provide functional life history requirements for instream fish and wildlife resources.

5. Other Fish and Wildlife Habitat Conservation Areas

Coastal resident cutthroat trout is present in the Charley Creek Reach. Coastal resident trout use habitats in nearly the entire shoreline jurisdiction, and cutthroat trout are WDFW designated priority species due to their recreational value. Additionally, bald eagles are likely present in this reach.

2.01.03 REACH 3 - CHEHALIS RIVER - ABERDEEN

The Chehalis River – Aberdeen Reach is approximately 429 acres. Land cover is comprised of 50 percent open water, 15 percent woody wetlands, nine percent low intensity development, seven percent medium intensity development, six percent high intensity development, four percent herbaceous, four percent barren land, three percent emergent herbaceous wetlands, three percent developed open space, and less than one percent evergreen forest. Eight percent (33 acres) of the Chehalis River Reach - Aberdeen is in public ownership.

A. Shoreline Characteristics

The Chehalis River – Aberdeen Reach is located in central Aberdeen and splits the city into its northern and southern banks. The reach flows directly into Grays Harbor. There are extensive levees and shoreline armoring present throughout the reach, but especially along the southern shoreline.

B. Land Use

Chehalis River – Aberdeen Reach merges with Elliot Slough and it is primarily used for passive recreation and log staging along the cleared land waterward of the levees.

The current land use patterns found in the Chehalis River - Aberdeen Reach are provided in Table 2-2 below.

Table 2-2. Current Land Use Patterns for the Chehalis River – Aberdeen Reach.

Current Land Use Patterns	Percentage of Reach
Industrial	39%
Vacant/Undeveloped	30%
Commercial	14%
Manufacturing	8%
Public Services	6%
Residential	<1%
Transportation/Communication/Utilities	<1%
Parks/Open Space	<1%

Current Land Use Patterns	Percentage of Reach
Cultural/Entertainment/Recreational	<1%

The zoning designations from the Title 17 – Zoning found in the Chehalis River – Aberdeen Reach are provided in Table 2-3 below.

Table 2-3. Current Zoning Designations for the Chehalis River – Aberdeen Reach.

Description	Symbol	Percentage of Reach
Industrial	I	53%
Single Family Residential	RS	18%
Waterfront Development	WD	14%
Multiple Family Residential	RM	12%
Commercial/ Residential	CR	2%
Light Industrial	LI	<1%
General Commercial	CG	<1%

C. Existing Public Access

Within the Chehalis River - Aberdeen Reach, residents have access to the shoreline at the Morrison Riverfront Park on the northern bank of the river, which includes waterfront access as well as a pavilion, picnic tables, and a fishing/viewing dock. A public access site adjacent to the Walmart provides access to an associated trail that connects to the Morrison Riverfront Park. A trail also connects the Morrison Riverfront Park to the Chehalis River via the East Aberdeen Waterfront Walkway. Aberdeen Ramp, also on the Chehalis River, provides boat access to the river via a concrete plank ramp on the site.

D. Shoreline Modifications

There are extensive shoreline modifications present throughout the Chehalis River – Aberdeen Reach. Most of the shoreline modifications present in the reach are along the northern bank of the Chehalis River. There is over 4,100 feet of dike/levee in the reach. Also present in the reach are 2,290 feet of rip rap, 375 feet of concrete bulkhead, 520 feet of landfill, 20 tide gates, and three partial road crossing blockages.

E. Ecological Functions

The Chehalis River – Aberdeen Reach scored low on the function assessment, primarily due to the extensive levees along the entire southern shoreline and armoring along the active channel. However, the reach provides an important migration corridor for species moving upstream and downstream to key habitats in the Chehalis River's tidal surge plain. Due to

levee construction and fill, the entire reach is disconnected permanently from the remainder of its historical CMZ.

1. Geologically Hazardous Areas

Forty-four percent of the area within the Chehalis River - Aberdeen Reach is subject to moderate to high risk of liquefaction hazards based on the soil characteristics, and 43 percent of the reach is within the mapped Cascadia Scenario 1A seismic hazard area.

2. Flood Hazard Areas

Eighty percent of the Chehalis River - Aberdeen Reach is within the 100-year floodplain.

3. Wetlands

Approximately 82 acres of identified wetlands exist within the Chehalis River - Aberdeen Reach, comprising 19 percent of the reach's total area.

4. Streams

Instream priority habitats exist within the Chehalis River - Aberdeen Reach, and serve as areas where a combination of physical, biological, and chemical processes and conditions interact to provide functional life history requirements for instream fish and wildlife resources.

5. Other Fish and Wildlife Habitat Conservation Areas

The following fish have been identified within the Chehalis River - Aberdeen Reach, with their associated habitat type and length of documented presence listed in Table 2-4 below:

Table 2-4. Fish Species in the Chehalis River - Aberdeen Reach

Fish Species	Habitat Type	Documented Presence
Bull Trout	Presence/Migration	9,050 ft.
Chinook Salmon	Presence/Migration	29,100 ft.
Chum Salmon	Presence/Migration	9,050 ft.
Coast Resident Cutthroat	Presence/Migration	10,999 ft.
Coho Salmon	Juvenile Rearing	1,948 ft.
Coho Salmon	Presence/Migration	9,050 ft.
Largemouth Bass	Presence/Migration	906 ft.
Steelhead Trout	Juvenile Rearing	1,593 ft.
Steelhead Trout	Spawning	843 ft.
Steelhead Trout	Presence/Migration	8 ft.

The Chehalis River – Aberdeen Reach is designated under the federal Endangered Species Act (ESA) as critical habitat for bull trout (75 FR 63898). The reach provides freshwater and marine foraging, migration, and overwintering habitat outside of the Hoh, Queets, and Quinault core areas where breeding populations occur. Coastal resident trout use habitats in nearly all of the shoreline jurisdictions, including this reach.

The lower estuarine waters of the Chehalis River are a common foraging area for harbor seals. Bald eagles are likely present in this reach. There are approximately 19 acres of Peregrine Falcon habitat in this reach.

2.01.04 REACH 4 – FRY CREEK - ABERDEEN

The Fry Creek - Aberdeen Reach is approximately 22 acres in area. Land cover is comprised of 46 percent medium intensity development, 41 percent low intensity development, and 13 percent high intensity development. Sixty-six percent (15 acres) of the Fry Creek - Aberdeen Reach is in public ownership.

A. Shoreline Characteristics

The Fry Creek – Aberdeen Reach extends to the north from the eastern portion of Grays Harbor North Bank Reach into the city of Aberdeen. The shoreline has been extensively modified throughout its history to make the surrounding area suitable for development, which is primarily comprised of industrial uses.

B. Land Use

Fry Creek Reach – Aberdeen is an industrial reach that ranges from standard to light industrial land uses. The zoning designations from AMC Title 17 – Zoning are Industrial (88 percent) and Light Industrial (12 percent).

C. Existing Public Access

There is no existing public access to shorelines in the Fry Creek - Aberdeen Reach.

D. Shoreline Modifications

Shoreline modifications present in the Fry Creek – Aberdeen Reach are limited to eight tide gates and one partial road-crossing blockage. There is no visible or identified shoreline armoring.

E. Ecological Functions

The Fry Creek - Aberdeen Reach scored low on the functional assessment. The reach is highly altered by development and by reduced vegetative conditions. Fry Creek likely once meandered throughout the city, prior to substantial fill, development, and channelization. Therefore, a CMZ is no longer present in this constructed channel and floodplain.

1. Geologically Hazardous Areas

The majority, or 96 percent, of the area within the Fry Creek - Aberdeen Reach is subject to moderate to high risk of liquefaction hazards based on the soil characteristics. The entire extents of the reach are within the mapped Cascadia Scenario 1A seismic hazard area.

2. Flood Hazard Areas

Nineteen percent of the Fry Creek - Aberdeen Reach is within the 100-year floodplain.

3. Wetlands

There are no identified wetlands within the Fry Creek – Aberdeen Reach.

4. Streams

Instream priority habitats exist within the Fry Creek - Aberdeen Reach, and serve as areas where a combination of physical, biological, and chemical processes and conditions interact to provide functional life history requirements for instream fish and wildlife resources.

5. Other Fish and Wildlife Habitat Conservation Areas

The following fish have been identified within the Fry Creek - Aberdeen Reach, with their associated habitat type and length of documented presence listed in Table 2-5 below:

Table 2-5. Fish Species in the Fry Creek - Aberdeen Reach

Fish Species	Habitat Type	Documented Presence
Coast Resident Cutthroat	Presence/Migration	532 ft.
Coho Salmon	Juvenile Rearing	532 ft.

Additionally, bald eagles are likely present in this reach. There are approximately two acres of Peregrine Falcon habitat in this reach.

2.01.05 REACH 5 – GRAYS HARBOR NORTH BANK

The Grays Harbor North Bank Reach is approximately 414 acres in area. Land cover is comprised of 76 percent open water, seven percent low intensity development, six percent medium intensity development, five percent high intensity development, three percent barren land, three percent herbaceous, and less than one percent emergent herbaceous wetlands and shrub/scrub. Six percent (22 acres) of the Grays Harbor North Bank Reach is in public ownership.

A. Shoreline Characteristics

The Grays Harbor North Bank Reach runs adjacent to the northern bank of Aberdeen's shoreline along the Chehalis River as it spills into Grays Harbor. Two other reaches, Fry Creek – Aberdeen and Chehalis River – Aberdeen, feed directly into this reach. The shoreline has been extensively modified and armored.

B. Land Use

Grays Harbor North Bank Reach is used as industrial land; industrial land with buildings; commercial land; churches; and other water systems transportation, communication, and utilities. The zoning designations from AMC Title 17 – Zoning found in the Grays Harbor North Bank Reach are Industrial (75 percent) and Light Industrial (25 percent).

The current upland land use patterns found in the Grays Harbor North Bank Reach are provided in Table 2-6 below.

Table 2-6. Current Land Use Patterns for the Grays Harbor North Bank Reach.

Current Land Use Patterns	Percentage of Reach
Industrial	67%
Commercial	25%
Public Services	5%
Transportation/Communication/Utilities	2%
Manufacturing	<1%

C. Existing Public Access

There is no existing public access to shorelines in the Grays Harbor North Bank Reach.

D. Shoreline Modifications

Much of the north shore of Grays Harbor waterfront has been filled in the past and subsequently armored. Tide gates placed throughout the reach are necessary to prevent marine or river inundation of developed areas during high water events. These gates are

most likely at least a partial barrier to fish, though most stormwater infrastructure does not provide access to valuable habitat.

Table 2-7 lists shoreline modifications observed on aerial photographs in the course of doing reach functional assessments. Comprehensive information on shoreline modifications is not available for this reach.

Table 2-7. Grays Harbor North Bank Reach Shoreline Modifications.

Shoreline Modifications	
1,514 feet of concrete bulkhead	
7,652 feet of landfill	
2,000 feet of rip rap	
550 feet of wooden bulkhead	
8 tide gates	
1 total road crossing blockage	

E. Ecological Functions

The Grays Harbor North Bank Reach scored low on the function assessment, due to extensive industrial development and shoreline modifications that reduce many of the functions provided by native vegetation and wetlands that would occur with less developed conditions. Although functions in the reach are relatively impaired due to historical filling and development, the reach is an important migration corridor for salmon that migrate from the Chehalis River and its tributaries to the Pacific Ocean.

1. Geologically Hazardous Areas

Thirteen percent of the area within the Grays Harbor North Bank Reach is subject to moderate to high risk of liquefaction hazards based on the soil characteristics. Sixteen percent of the reach is within the mapped Cascadia Scenario 1A seismic hazard area.

2. Flood Hazard Areas

Thirty-five percent of the Grays Harbor North Bank Reach is within the 100-year floodplain.

3. Wetlands

There are no identified wetlands within the Grays Harbor North Bank Reach.

4. Streams

No river or stream features within the Grays Harbor North Bank Reach qualify as an instream habitat area. The shorelines within this reach are more closely associated with marine habitats and ecological processes, however, since the entire shoreline

jurisdiction is dominated by river and stream water features, there is a close ecological association with nearby instream habitats.

5. Other Fish and Wildlife Habitat Conservation Areas

The following fish have been identified within the Grays Harbor North Bank Reach, with their associated habitat type and length of documented presence listed in Table 2-8 below:

Table 2-8. Fish Species in the Grays Harbor North Bank Reach.

Fish Species	Habitat Type	Documented Presence
Coast Resident Cutthroat	Presence/Migration	195 ft.
Coho Salmon	Juvenile Rearing	214 ft.

The Grays Harbor North Bank Reach is designated under the ESA as critical habitat for bull trout (75 FR 63898).

Coastal resident trout use habitats in nearly all of the shoreline jurisdictions, including Grays Harbor. Forage fish spawning areas including sand lance, smelt, and herring spawning are mapped just outside of the Grays Harbor North Bank Reach, but they may indirectly support eelgrass and coastal nearshore habitat in the shoreline jurisdiction by providing water quality and rearing habitat for larvae and juvenile forage fish.

Numerous species of groundfish and rockfish are state priority species and may be present in Grays Harbor. Marine shorelines in Grays Harbor are designated EFH for English sole (Pleuronectes vetulus) and black rockfish (Sebastes melanops). Although groundfish and rockfish are more likely to use habitat in the outer harbor and offshore areas due to their habitat preferences, their presence within the shoreline jurisdiction has been identified.

Bald eagles are likely present in this reach. Common loons (Gavia inmer), a state sensitive species, are regularly observed foraging for fish in the cities' marines shorelines, including the Grays Harbor North Bank Reach. Other priority marine birds such as brown pelican (Pelecanus occidentalis), listed as endangered in the state, may occasionally enter the cities' shoreline areas during migration or foraging forays, although their presence is limited and regular concentrations are not mapped by WDFW.

2.01.06 REACH 6 – GRAYS HARBOR SOUTH BANK

The Grays Harbor South Bank Reach is approximately 603.4 acres in area. Land cover is comprised of 50 percent open water, 20 percent emergent herbaceous wetlands, 12 percent woody wetlands, 11 percent barren lands, two percent herbaceous, two percent low intensity development, two percent developed open space, and less than one percent of shrub/scrub, medium intensity development, and high intensity development. Ten percent of the Grays Harbor South Bank Reach is in public ownership.

A. Shoreline Characteristics

The Grays Harbor South Bank Reach runs adjacent to the southern bank of Aberdeen's shoreline along the Chehalis River as it spills into Grays Harbor. There is less development in this reach than the North Bank, but there are still modifications and armoring present throughout the shoreline.

B. Land Use

Grays Harbor South Bank Reach is zoned primarily for Industrial use. The upland zoning designations are: Industrial (89 percent), Single Family Residential (7 percent), Light Industrial (2 percent), Commercial/Residential (2 percent), and General Commercial (<1 percent).

C. Existing Public Access

There is no existing public access to shorelines in the Grays Harbor South Bank Reach.

D. Shoreline Modifications

The south shore of Grays Harbor within the Aberdeen shoreline jurisdiction is not as intensely developed as the north shore, and it requires less shoreline armoring and modification. There are levee systems (approximately 3,385 feet) in place that protect the city from both riverine and marine floods. Six tide gates placed throughout the reach are necessary to prevent marine or river inundation of developed areas during high water events. These gates are most likely at least a partial barrier to fish, though most stormwater infrastructure does not provide access to valuable habitat.

E. Ecological Functions

The Grays Harbor South Bank Reach scored moderate on the functional assessment, due to similar impairments as the north bank. However, it is less developed and it retains important vegetative characteristics. The riparian areas in the reach are relatively well connected with other habitats such as Charley Creek, Newskah Creek, and forested upland

areas outside the shoreline jurisdiction. Like the north bank, this reach is likely a key migration corridor for salmon.

1. Geologically Hazardous Areas

Nearly half of the area within the Grays Harbor South Bank Reach is subject to moderate to high risk of liquefaction hazards based on the soil characteristics, and nearly half of the reach is within the mapped Cascadia Scenario 1A seismic hazard area.

2. Flood Hazard Areas

Forty percent of the Grays Harbor South Bank Reach is within the 100-year floodplain.

3. Wetlands

There are approximately 328 acres of identified wetlands within the Grays Harbor South Bank Reach, comprising 54 percent of the reach.

4. Streams

No river or stream features within the Grays Harbor South Bank Reach qualify as an instream habitat area. The shorelines within this reach are more closely associated with marine habitats and ecological processes, however, since the entire shoreline jurisdiction is dominated by river and stream water features, there is a close ecological association with nearby instream habitats.

5. Other Fish and Wildlife Habitat Conservation Areas

The following fish have been identified within the Grays Harbor South Bank Reach, with their associated habitat type and length of documented presence listed on Table 2-9 below:

Table 2-9. Fish Species in the Grays Harbor South Bank Reach.

Fish Species	Habitat Type	Documented Presence
Coast Resident Cutthroat	Presence/Migration	195 ft.
Coho Salmon	Juvenile Rearing	214 ft.

The Grays Harbor South Bank Reach is designated under the ESA as critical habitat for bull trout (75 FR 63898). Coastal resident trout use habitats in nearly all of the shoreline jurisdictions, and are likely present in this reach.

Forage fish spawning areas including sand lance, smelt, and herring spawning are mapped just outside of the Grays Harbor South Bank Reach, but they may indirectly

support eelgrass and coastal nearshore habitat in the shoreline jurisdiction by providing water quality and rearing habitat for larvae and juvenile forage fish.

Numerous species of groundfish and rockfish are state priority species and may be present in Grays Harbor. Marine shorelines in Grays Harbor are designated EFH for English sole (Pleuronectes vetulus) and black rockfish (Sebastes melanops). Although groundfish and rockfish are more likely to use habitat in the outer harbor and offshore areas due to their habitat preferences, their presence within the shoreline jurisdiction has been identified.

Bald eagles are likely present in this reach. Common loons (Gavia inmer), a state sensitive species, are regularly observed foraging for fish in the cities' marines shorelines, including the Grays Harbor South Bank Reach. Other priority marine birds such as brown pelican (Pelecanus occidentalis), listed as endangered in the state, may occasionally enter the cities' shoreline areas during migration or foraging forays, although their presence is limited and regular concentrations are not mapped by WDFW.

2.01.07 REACH 7 – NEWSKAH CREEK

The Newskah Creek Reach is approximately 12 acres in area. Land cover is comprised of 99 percent wetlands and less than one percent of low intensity development. Nearly 100 percent of the Newskah Creek Reach is in public ownership, with 69 percent of public land owned by the city of Aberdeen and 31 percent owned by the WDFW.

A. Shoreline Characteristics

The Newskah Creek Reach is located along the southwestern boundary of the city and flows into the Grays Harbor South Bank Reach. The reach is zoned almost entirely industrial, but has seen very little development. The most prevalent use currently is the Bishop Athletic Complex, a large recreational area consisting of multiple soccer and ball fields.

B. Land Use

The Newskah Creek Reach is a restored estuarine riparian area. The reach includes portions of the Bishop Athletic Complex. The reach is zoned Industrial.

C. Existing Public Access

There is no existing public access to shorelines in the Newskah Creek Reach.

D. Shoreline Modifications

A limited amount, or 610 feet, of riprap shoreline armoring is present in the Newskah Creek Reach, as observed on aerial photographs in the course of doing reach functional assessments.

E. Ecological Functions

The Newskah Creek Reach scored high on the functional assessment. The only criteria with a low rank are related to water-quality concerns including temperature and bacteria. The reach includes a restoration site in the floodplain and riparian buffer between the creek and the adjacent Bishop Athletic Complex. The floodplain side channel and LWD in the restored floodplain provide a complex habitat structure that supports a variety of species. Newskah Creek channel migration is dominated by marine flooding events that extend throughout the lower portions of the creek, including the reach in Aberdeen's shoreline jurisdiction.

1. Geologically Hazardous Areas

All of the area within the Newskah Creek Reach is subject to moderate to high risk of liquefaction hazards based on the soil characteristic. The entire extents of the reach are within the mapped Cascadia Scenario 1A seismic hazard area.

2. Flood Hazard Areas

Nearly 75 percent of the Newskah River Reach is within the 100-year floodplain.

3. Wetlands

Approximately seven acres of identified wetlands are found in the Newskah Creek Reach, comprising 60 percent of the total reach area.

4. Streams

Instream priority habitats exist within the Newskah Creek Reach, and serve as areas where a combination of physical, biological, and chemical processes and conditions interact to provide functional life history requirements for instream fish and wildlife resources.

5. Other Fish and Wildlife Habitat Conservation Areas

No fish or wildlife species have been directly identified within the Newskah Creek Reach, but ecological functions present throughout the reach certainly maintain natural processes that support fish and other wildlife.

2.01.08 REACH 8 – WEDEKIND CONFLUENCE

The Wedekind Confluence Reach is approximately 45 acres in area. Land cover is comprised of 29 percent developed open space, 28 percent emergent herbaceous wetlands, 21 percent woody wetlands, seven percent hay/pasture, six percent evergreen forest, four percent low intensity development, two percent deciduous forest, and two percent shrub/scrub. Nearly 90 percent of the Wedekind Confluence Reach is owned by the city of Aberdeen.

A. Shoreline Characteristics

The Wedekind Confluence Reach is located to the north-west of the Aberdeen at the convergence of Wedekind Creek and Wynoochee River. The majority of the reach is undeveloped and covered by forest and wetlands. The city has a water diversion facility located in this reach, which impacts the ecological functions of the shoreline.

B. Land Use

Wedekind Confluence Reach is primarily forested and undisturbed riparian areas. The zoning designation from AMC Title 17 – Zoning found in the Wedekind Confluence Reach is Industrial.

C. Existing Public Access

There is no existing public access to shorelines in the Wedekind Confluence Reach.

D. Shoreline Modifications

Although not present within the reach itself, a water supply diversion dam on the Wynoochee River has caused upstream deposition, which has initiated significant river migration upstream from the dam. There are no other shoreline modifications in the reach.

E. Ecological Functions

The Wedekind Confluence Reach exhibits stream related hydrologic functions including flood protection and support of base flows. The reach scored moderate or high in most categories, with a relatively high rank overall on the functional assessment. Functions may be limited due to vegetation conditions and altered shoreline, primarily associated with the city's water diversion facility.

1. Geologically Hazardous Areas

Sixty-nine percent of the area within the Wedekind Confluence Reach is subject to moderate to high risk of liquefaction hazards based on the soil characteristics.

2. Flood Hazard Areas

Ninety-three percent of the Wedekind Confluence Reach is within the 100-year floodplain.

3. Wetlands

Approximately 12 acres of identified wetlands are within the Wedekind Confluence Reach, comprising 26 percent of the reach's total area.

4. Streams

Instream priority habitats exist within the Wedekind Confluence Reach, and serve as areas where a combination of physical, biological, and chemical processes and conditions interact to provide functional life history requirements for instream fish and wildlife resources.

5. Other Fish and Wildlife Habitat Conservation Areas

The following fish have been identified within the Wedekind Confluence Reach, with their associated habitat type and length of documented presence listed in Table 2-10 below:

Table 2-10. Fish Species in the Wedekind Confluence Reach.

Fish Species	Habitat Type	Documented Presence
Bull Trout	Presence/Migration	1,628 ft.
Chinook Salmon	Spawning	1,628 ft.
Chum Salmon	Spawning	1,628 ft.
Coast Resident Cutthroat	Presence/Migration	3,610 ft.
Coho Salmon	Spawning	3,610 ft.
Steelhead Trout	Spawning	1,628 ft.
Steelhead Trout	Presence/Migration	1,628 ft.

Harlequin duck priority habitat areas are mapped in within the Wedekind Confluence Reach. There are approximately 45 acres of Harlequin Duck habitat located in this reach.

2.01.09 REACH 9 – WISHKAH RIVER

The Wishkah River Reach is approximately 211 acres in area. Land cover is comprised of 24 percent low intensity development, 17 percent woody wetlands, 13 percent developed open space, 13 percent barren land, 10 percent medium intensity development, seven percent

emergent herbaceous wetlands, five percent evergreen forest, five percent high intensity development, four percent open water, and less than one percent deciduous forest and mixed forest. Six percent of the Wishkah River Reach is in public ownership.

A. Shoreline Characteristics

The Wishkah River Reach extends north through Aberdeen from the Chehalis River — Aberdeen Reach. Multiple modifications present throughout the shoreline are related to the development intensity that occurs adjacent to the reach. Much of the land in the reach contains wetlands, which account for the majority of the vacant and undeveloped land.

B. Land Use

Wishkah River Reach is mostly undeveloped land, platted land, and single-family households. The east shore of the Wishkah River contains a significant segment of undeveloped, forested shorelands.

The zoning designations from AMC Title 17 – Zoning found in the Wishkah River Reach are provided in Table 2-11 below.

Table 2-11. Current Zoning Designations for the Wishkah River Reach.

Description	Symbol	Percentage of Reach
Multiple Family Residential	RM	54%
Single Family Residential	RS	29%
Waterfront Development	WD	14%
Light Industrial	LI	2%
General Commercial	CG	1%

C. Existing Public Access

There is no existing public access to shorelines in the Wishkah River Reach.

D. Shoreline Modifications

The Wishkah River Reach has limited bulkhead armoring and multiple tide gates present throughout the shoreline. Table 2-12 lists shoreline modifications observed on aerial photographs in the course of doing reach functional assessments.

Table 2-12. Wishkah River Reach Shoreline Modifications.

Shoreline Modifications		
	368 feet of wooden bulkhead	
	17 tide gates	
	1 partial road crossing blockage	

E. Ecological Functions

Functions in The Wishkah River Reach are moderate based on the functional assessment, partly due to numerous docks, piling, bridge structures, bulkheads, tide gates, altered vegetation, and development throughout the reach. Channel and flow configuration is simple, and lacks LWD, limiting some of the hydrologic and habitat functions of the reach.

1. Geologically Hazardous Areas

Sixty-six percent of the area within the Wishkah River Reach is subject to moderate to high risk of liquefaction hazards based on the soil characteristics. Nearly 90 percent of the reach is within the mapped Cascadia Scenario 1A seismic hazard area.

2. Flood Hazard Areas

The Wishkah River Reach has 80 percent of its total area within the 100-year floodplain. The CMZ of the Wishkah River reach has not been formally mapped, but it likely extends beyond the channel in the upstream portions of the reach where the floodplain wetlands are located. However, the historical CMZ does not extend into presently developed areas.

3. Wetlands

Approximately 84 acres of identified wetlands exist within the Wishkah River Reach, comprising 40 percent of the reach's total area.

4. Streams

Instream priority habitats exist within the Wishkah River Reach, and serve as areas where a combination of physical, biological, and chemical processes and conditions interact to provide functional life history requirements for instream fish and wildlife resources.

5. Other Fish and Wildlife Habitat Conservation Areas

The following fish have been identified within the Wishkah River Reach, with their associated habitat type and length of documented presence listed in Table 2-13 below:

Table 2-13. Fish Species in the Wishkah River Reach.

Fish Species	Habitat Type	Documented Presence
Bull Trout	Presence/Migration	10,438 ft.
Chinook Salmon	Juvenile Rearing	10,438 ft.
Chum Salmon	Spawning	10,438 ft.
Coast Resident Cutthroat	Presence/Migration	10,839 ft.

Fish Species	Habitat Type	Documented Presence
Coho Salmon	Juvenile Rearing	10,438 ft.
Coho Salmon	Spawning	401 ft.
Largemouth Bass	Presence/Migration	10,839 ft.
Steelhead Trout	Presence/Migration	10,438 ft.

2.02 CITY OF COSMOPOLIS

2.02.01 REACH 10 - CHEHALIS RIVER - COSMOPOLIS

The Chehalis River - Cosmopolis Reach is approximately 255 acres in area. Land cover is comprised of 41 percent open water, 35 percent woody wetlands, 12 percent emergent herbaceous wetlands, seven percent low intensity development, two percent barren land, two percent developed open space, one percent high intensity development, and one percent medium intensity development. Over half, or 63 percent, of the Chehalis River – Cosmopolis Reach is in public ownership. The largest public landowner is the Port of Grays Harbor.

A. Shoreline Characteristics

The Chehalis River – Cosmopolis Reach cuts through the northeastern portion of the city and creates the northern and southern banks of the city. The southern bank has a higher development intensity related to the location of the majority of the city, while the northern bank is largely undeveloped.

B. Land Use

The Chehalis River is zoned Heavy Commercial and Industrial Flood Hazard. Cosmo Specialty Fibers is a large mill within the reach. The remainder of the reach is mostly open water and wetlands. A WDFW boat launch is located in the reach, and it provides public access to the shoreline.

The zoning designations from Cosmopolis Municipal Code (CMC) Title 18 – Zoning found in the Chehalis River Reach are provided in Table 2-14 below.

Table 2-14. Current Zoning Designations for the Chehalis River - Cosmopolis Reach.

Description	Symbol	Percentage of Reach
Manufacturing	M	74%
Public Reserve	PR	18%
Waterfront Use	WUD	8%

C. Existing Public Access

Public access in the Chehalis River – Cosmopolis Reach include the Weyerhaeuser Boat Ramp along the south bank of the river, which includes one asphalt ramp, one gravel ramp, and fifty gravel parking spaces. The boat ramp is influenced by fluctuations in the river and tidal changes. A small park marking the Cosmopolis Treaty Grounds is located on the riverfront, and includes a mural and small recreational structure. A bike and pedestrian trail also runs along the river.

D. Shoreline Modifications

A levee (approximately 2,900 feet) exists between the city and the Chehalis River approximately along the former Northern Pacific Railway alignment between the Weyerhaeuser property and the city limits. A portion of the levee near the center of the city appears to be armored with rock due to the proximity of the levee with the active channel. Within the Weyerhaeuser property, there also appears to be shoreline hardening to protect fill, and possibly fill placed to prevent inundation from the Chehalis River.

Table 2-15 lists shoreline modifications observed on aerial photographs in the course of doing reach functional assessments.

Table 2-15. Chehalis River – Cosmopolis Reach Shoreline Modifications.

E. Ecological Functions

The Chehalis River – Cosmopolis Reach is evaluated in two subreaches in the functional assessment because of the unequal development intensity present along the north and south banks. The north bank scored high on the functional assessment, primarily because it is currently undeveloped and retains good vegetation structure and hydrologic functions. The south bank is comparatively more developed than the north bank and ranks moderate on the functional assessment. It is characterized partly by a levee and reduced and altered vegetation.

Estuarine wetlands along the upstream (eastern) portion of the reach and forested wetlands in the surge plain along an unnamed slough provide key habitat and water-quality functions that are relatively unimpaired by development compared to other portions of the reach. Due to levee construction and fill, the entire subreach is disconnected permanently from the remainder of its historical CMZ, with the exception of 1,000 feet upstream of the

unnamed slough. Upstream (east) of the slough, all area within the city limits is within the historical CMZ.

1. Geologically Hazardous Areas

Sixty-three percent of the area within the Chehalis River - Cosmopolis Reach is subject to moderate to high risk of liquefaction hazards based on the soil characteristics, and 56 percent of the reach is within the mapped Cascadia Scenario 1A seismic hazard area.

2. Flood Hazard Areas

The Chehalis River - Cosmopolis Reach has 96 percent of its total area within the 100-year floodplain.

3. Wetlands

Approximately 108 acres of identified wetlands exist within the Chehalis River - Cosmopolis Reach, comprising 42 percent of the reach's total area.

4. Streams

Instream priority habitats exist within the Chehalis River - Cosmopolis Reach, and serve as areas where a combination of physical, biological, and chemical processes and conditions interact to provide functional life history requirements for instream fish and wildlife resources.

5. Other Fish and Wildlife Habitat Conservation Areas

The following fish have been identified within the Chehalis River - Cosmopolis Reach, with their associated habitat type and length of documented presence listed in Table 2-16 below:

Table 2-16. Fish Species in the Chehalis River - Cosmopolis Reach.

Fish Species	Habitat Type	Documented Presence
Bull Trout	Presence/Migration	5,370 ft.
Chinook Salmon	Presence/Migration	16,111 ft.
Chum Salmon	Presence/Migration	5,370 ft.
Coast Resident Cutthroat	Presence/Migration	5,370 ft.
Coho Salmon	Presence/Migration	6,048 ft.
Steelhead Trout	Presence/Migration	10,741 ft.

The lower estuarine waters of the Chehalis River are a common foraging area for harbor seals. Bald eagles are likely present in this reach. There are approximately 52 acres of Wood Duck habitat in this reach.

2.02.02 REACH 11 – MILL CREEK

The Mill Creek Reach is approximately 44 acres in area. Land cover is comprised of 76 percent woody wetlands, 10 percent developed open space, six percent low intensity development, six percent emergent herbaceous wetlands, two percent high intensity development, and less than one percent medium intensity development. Over 20 percent, or 9 acres, of the Mill Creek Reach is owned by the city of Cosmopolis.

A. Shoreline Characteristics

The Mill Creek Reach is located along the northwestern corner of Cosmopolis' city boundary and is comprised primarily of wetlands. The reach has been extensively filled and modified to create a constructed channel and floodplain.

B. Land Use

The reach is mostly open water and wetlands. The zoning designations from CMC Title 18 – Zoning found in the Mill Creek Reach are provided in Table 2-17 below.

Table 2-17. Current Zoning Designations for the Mill Creek Reach.

Description	Symbol	Percentage of Reach
Multiple Use	MU	81%
Medium Density Residential	R57	18%
Public Reserve	PR	2%

C. Existing Public Access

A rail trail, the Basich Trailway, connects the city of Cosmopolis to Aberdeen through the Mill Creek Reach wetlands.

D. Shoreline Modifications

Mill Creek has been regulated by a USACE structure at its confluence with the Chehalis River. The tide gate at the Mill Creek confluence with the Chehalis River modifies natural geomorphic processes at this ecological hot spot. The tide gate is contained within the levee that is parallel to the Chehalis River shoreline. Additionally, one partial road-crossing blockage was observed on aerial photographs in the course of doing reach functional assessments.

E. Ecological Functions

The Mill Creek Reach ranks moderately on the functional assessment, primarily due to the presence of wetlands and quality vegetation cover in the northern portion of the reach. Fill and shoreline modifications such as culvert crossings and tide gates may impair hydrologic and habitat functions, particularly in the heavily developed southern portion of the reach. Mill Creek likely once meandered throughout the city, prior to substantial fill, development, and channelization. Therefore, a CMZ is no longer present in the constructed channel and floodplain.

1. Geologically Hazardous Areas

All of the area within the Mill Creek Reach is subject to moderate to high risk of liquefaction hazards based on the soil characteristics, and the entire reach is within the mapped Cascadia Scenario 1A seismic hazard area.

2. Flood Hazard Areas

The Mill Creek Reach has 42 percent of its total area within the 100-year floodplain.

3. Wetlands

Approximately 43 acres of identified wetlands exist within the Mill Creek Reach, comprising 100 percent of the reach's total area.

4. Streams

Instream priority habitats exist within the Mill Creek Reach, and serve as areas where a combination of physical, biological, and chemical processes and conditions interact to provide functional life history requirements for instream fish and wildlife resources.

5. Other Fish and Wildlife Habitat Conservation Areas

Coho salmon have been identified within the Mill Creek Reach.

2.03 CITY OF HOQUIAM

2.03.01 REACH 12 – EAST HOQUIAM RIVER

The East Hoquiam River Reach is approximately 53 acres in area. Land cover is comprised of 43 percent woody wetlands, 15 percent low intensity development, 12 percent barren land, 11 percent open water, seven percent emergent herbaceous wetlands, six percent medium intensity development, four percent developed open space, two percent high intensity development, and less than one percent of shrub/scrub and mixed forest.

A. Shoreline Characteristics

The East Hoquiam River Reach is located to the north of the city and to the northeast of the East Fork Hoquiam River and Hoquiam River confluence. There is residential and industrial development along the east bank in the reach, although the majority of the reach is identified as wetlands. There are small streams that snake through the reach and connect to the Hoquiam River Reach which provide limited ecological functions.

B. Land Use

The East Hoquiam River Reach is primarily undeveloped. Nearly one quarter of land cover is industrial uses. The zoning designations from Hoquiam Municipal Code (HMC) Chapter 10.03 found in the East Hoquiam River Reach are provided in Table 2-18 below.

Table 2-18. Current Zoning Designations for the East Hoquiam River Reach.

Description	Symbol	Percentage of Reach
High Density Residential	R2	68%
Industrial	I	32%

C. Existing Public Access

There is no existing public access to shorelines in the East Hoquiam Reach.

D. Shoreline Modifications

Along the rivers throughout Hoquiam small rock revetments and "sugar dikes," small berms or levees comprised of pushed-up native soil, are common. Abandoned piles, some of which may be creosote treated, are also common in the rivers. The information on the rivers throughout the city is limited and generally of poor quality. Shoreline modifications observed on aerial photographs in the course of doing reach functional assessments include 410 feet of wooden bulkhead and two tide gates.

E. Ecological Functions

The East Hoquiam River Reach is ranked moderate on the functional assessment. A significant wetland area east of Broadway Avenue contains most of the wetlands in the reach (62 percent of the reach is mapped as wetland in the NWI). Hydrologic and habitat functions in the reach may be reduced by shoreline modifications including hard armoring along the east bank and piling along the channel.

1. Geologically Hazardous Areas

Nearly all, or 93 percent, of the area within the East Hoquiam River Reach is subject to moderate to high risk of liquefaction hazards based on the soil characteristics. Fifteen percent of the reach is within the mapped Cascadia Scenario 1A seismic hazard area.

2. Flood Hazard Areas

The East Hoquiam River Reach has 61 percent of its total area within the 100-year floodplain. Although a CMZ was not formally mapped, it is likely that the East Hoquiam River historical CMZ extends from valley wall to valley wall, which encompasses much of the Woodlawn neighborhood.

3. Wetlands

Approximately 33 acres of identified wetlands exist within the East Hoquiam River Reach, comprising 62 percent of the reach's total area.

4. Streams

Instream priority habitats exist within the East Hoquiam River Reach, and serve as areas where a combination of physical, biological, and chemical processes and conditions interact to provide functional life history requirements for instream fish and wildlife resources.

5. Other Fish and Wildlife Habitat Conservation Areas

The following fish have been identified within the East Hoquiam River Reach, with their associated habitat type and length of documented presence listed in Table 2-19 below:

Table 2-19. Fish Species in the East Hoquiam River Reach.

Fish Species	Habitat Type	Documented Presence
Chinook Salmon	Spawning	303 ft.
Chum Salmon	Spawning	303 ft.
Coast Resident Cutthroat	Presence/Migration	303 ft.
Coho Salmon	Juvenile Rearing	303 ft.
Coho Salmon	Presence/Migration	845 ft.
Steelhead Trout	Presence/Migration	303 ft.

2.03.02 REACH 13 - FRY CREEK - HOQUIAM

The Fry Creek - Hoquiam Reach is approximately 27 acres in area. Land cover is comprised of 53 percent low intensity development, 23 percent high intensity development, 23 percent

medium intensity development, and less than one percent of developed open space, open water, emergent herbaceous wetland. Nearly 84 percent, or 23 acres of the Fry Creek – Hoquiam Reach is in public ownership, and the Port of Grays Harbor owns 21 of these acres.

A. Shoreline Characteristics

The Fry Creek – Hoquiam Reach extends north on two divergent paths from the Grays Harbor Reach in the southeast portion of the city. The shoreline has been heavily modified in the past to accommodate the medium and high intensity development located within the reach.

B. Land Use

The Fry Creek Reach is almost entirely covered by industrial uses. The zoning designation from HMC Chapter 10.03 found in the Fry Creek - Hoquiam Reach is Industrial (I).

C. Existing Public Access

There is no existing public access to shorelines in the Fry Creek – Hoquiam Reach.

D. Shoreline Modifications

Table 2-20 lists the total length of dikes and levees for reaches where they are found in the available data, along with other shoreline modifications observed on aerial photographs in the course of doing reach functional assessments.

Table 2-20. Fry Creek – Hoquiam Reach Shoreline Modifications.

Sum of Dike and Levee Length (feet)	Other Shoreline Modifications
2,300	257 feet of rip rap
	2 tide gates

E. Ecological Functions

The Fry Creek – Hoquiam Reach is ranked low on the functional assessment. The reach is highly modified from historical conditions by fill and channelization.

1. Geologically Hazardous Areas

Nearly three-quarters of the area within the Fry Creek – Hoquiam Reach is subject to moderate to high risk of liquefaction hazards based on the soil characteristics. The entire reach is within the mapped Cascadia Scenario 1A seismic hazard area.

2. Flood Hazard Areas

The Fry Creek - Hoquiam Reach has 12 percent of its total area within the 100-year floodplain. Fry Creek likely once meandered throughout the city, prior to substantial fill, development, and channelization. Therefore, a CMZ is no longer present in this constructed channel and floodplain.

3. Wetlands

Slightly over one acre of identified wetlands exists within the Fry Creek - Hoquiam Reach, comprising 5 percent of the reach's total area.

4. Streams

Instream priority habitats exist within the Fry Creek - Hoquiam Reach, and serve as areas where a combination of physical, biological, and chemical processes and conditions interact to provide functional life history requirements for instream fish and wildlife resources.

5. Other Fish and Wildlife Habitat Conservation Areas

The following fish have been identified within the Fry Creek - Hoquiam Reach, with their associated habitat type and length of documented presence listed in Table 2-21 below:

Table 2-21. Fish Species in the Fry Creek - Hoquiam Reach.

Fish Species	Habitat Type	Documented Presence
Coast Resident Cutthroat	Presence/Migration	1,731 ft.
Coho Salmon	Presence/Migration	1,731 ft.

Coastal resident trout use habitats in nearly all of the shoreline jurisdictions, and cutthroat trout are WDFW designated priority species due to their recreational value.

Olympic mudminnow (Novumbra hubbsi) presence is not well documented throughout the cities' shoreline jurisdictions, however their range includes all the cities' freshwater shorelines. Their typical environment includes slow-moving streams, wetlands, ponds, ditches, or sloughs with muddy substrate, still or slow moving water, and areas with abundant aquatic vegetation. Wetland protection is considered essential for the conservation of the species (WDFW 2013b).

Bald eagles are present throughout the cities' shorelines and have been observed perching on natural and human-made structures throughout the shoreline jurisdiction. There are approximately 20 acres of Peregrine Falcon habitat in this reach.

2.03.03 REACH 14 – GRAYS HARBOR

The Grays Harbor Reach is approximately 4,778 acres in area. Land cover is comprised of 36 percent open water, 26 percent emergent herbaceous wetlands, 19 percent barren land, six percent woody wetlands, four percent herbaceous, three percent developed open space, two percent low intensity development, one percent medium intensity development, and less than one percent high intensity development, deciduous forest, and shrub/scrub. Fifteen percent (731 acres) of the Grays Harbor Reach is in public ownership, with 569 acres of public land owned by the Port of Grays Harbor.

A. Shoreline Characteristics

The Grays Harbor Reach extends to the Hoquiam boundaries, but the harbor is connected to the Pacific Ocean outside of the city limits, creating an ecologically diverse reach. The shoreline has experienced extensive fill and creation of a peninsula that is used as the Bowerman Airport. Adjacent to the north of the airport is the Bowerman Basin, which accounts for a large portion of the Grays Harbor National Wildlife Refuge. The Grays Harbor Reach also encompasses the Rennie Island shoreline.

B. Land Use

The predominant land use in the Grays Harbor reach is industrial and transportation, communication, and utilities. The zoning designations from HMC Chapter 10.03 found in the Grays Harbor Reach are provided in Table 2-22 below.

Table 2-22. Current Zoning Designations for the Grays Harbor Reach.

Description	Symbol	Percentage of Reach
Industrial		46%
Natural Resources	NR	42%
Low Density Residential	R1	6%
Waterfront Overlay District	WF-1	6%

C. Existing Public Access

The Port of Grays Harbor Viewing Tower provides scenic views of the harbor and Rennie Island. A public boat launch is located adjacent to tower. Bowerman Basin, located just north of Bowerman Airport, provides excellent bird watching opportunities.

D. Shoreline Modifications

There has been extensive fill along the entire length of the Grays Harbor shoreline. This includes the formation of a new peninsula that now contains the Bowerman Airport.

Formerly Moon Island, at the west end of the airport, was an island separated from the mainland by a shallow tidal channel (US Coast and Geodetic Survey 1911). In addition to the fill, most of the shoreline along Grays Harbor that has been modified has required some sort of protection. This includes, but is not limited to the construction of levees, timber revetments, and placement of rock and other structural protection.

Table 2-23 lists the total length of dikes and levees along with other shoreline modifications observed on aerial photographs in the course of doing reach functional assessments.

Table 2-23. Grays Harbor Reach Shoreline Modifications.

Shoreline Modifications	
18,494 feet of dikes and/or levees	
32,044 feet of landfill	
14,196 feet of rip rap	
5 tide gates	

E. Ecological Functions

The Grays Harbor Reach ranked moderate on the functional assessment, primarily due to habitat features that support numerous priority species, despite a wide range of shoreline modifications that reduce other functions of the shoreline in many respects. A significant portion of the Grays Harbor National Wildlife Refuge occurs in this reach in the Bowerman Basin between Moon Island (Bowerman Airport) and the north shore along SR 109.

1. Geologically Hazardous Areas

Ten percent of the area within the Grays Harbor Reach is subject to moderate to high risk of liquefaction hazards based on the soil characteristics, and 11 percent of the reach is within the mapped Cascadia Scenario 1A seismic hazard area.

2. Flood Hazard Areas

The Grays Harbor Reach has 46 percent of its total area within the 100-year floodplain.

3. Wetlands

Approximately 614 acres of identified wetlands exist within the Grays Harbor Reach, comprising 13 percent of the reach's total area. A forested wetland west of South Adam Street likely provides water-quality functions and additional habitat functions. Wetlands are less common in the more developed areas, much of which are built on historical fill and not supporting shoreline functions to the same degree as less developed areas in the reach.

4. Streams

No river or stream features within the Grays Harbor Reach qualify as instream habitat area. The shorelines within this reach are more closely associated with marine habitats and ecological processes, however, since the entire shoreline jurisdiction is dominated by river and stream water features, there is a close ecological association with nearby instream habitats.

5. Other Fish and Wildlife Habitat Conservation Areas

The following fish have been identified within the Grays Harbor Reach, with their associated habitat type and length of documented presence listed in Table 2-24 below:

Table 2-24. Fish Species in the Grays Harbor Reach.

Fish Species	Habitat Type	Documented Presence
Coast Resident Cutthroat	Presence/Migration	250 ft.
Coho Salmon	Spawning	250 ft.

In the Bowerman Basin, the wildlife refuge and the Port of Grays Harbor contain important habitat that also supports priority nearshore vegetation and dunegrass communities. Rennie Island and the north shore of Grays Harbor in the eastern portion of the reach also contain important nearshore and riparian vegetation communities. Estuarine wetlands, saltmarsh, and freshwater emergent wetlands are prevalent in Bowerman Bay and around Rennie Island, and provide functions related to sediment stabilization, bank protection, and habitat diversity for shoreline-dependent species.

Numerous species of groundfish and rockfish are state priority species and may be present in Grays Harbor. Marine shorelines in Grays Harbor are designated EFH for English sole (Pleuronectes vetulus) and black rockfish (Sebastes melanops). Although groundfish and rockfish are more likely to use habitat in the outer harbor and offshore areas due to their habitat preferences, their presence within the shoreline jurisdiction has been identified.

The Grays Harbor estuary is used by green sturgeon (Acipenser medirostis) and white sturgeon (Acipenser trensmontanus) as migratory congregation area during the summer and fall. Green sturgeon is listed as threatened under the ESA, and it utilizes the reach for rearing, feeding, and holding. No sturgeon spawning is thought to occur in Grays Harbor.

Grays Harbor Estuary is a common foraging area for harbor seals. The reach also supports a variety of other marine mammals, although they are usually observed in the outer harbor outside of the shoreline jurisdiction rather than within it. Stellar sea lions (Eumetopias jubatus), southern resident killer whales (Orcinus orca), humpback whales (Megaptera novaeangliae), which are federally listed species, and gray whales (Eschrichtius robustus), which are designated sensitive in Washington state, have been observed offshore and in the outer harbor. Occurrences of these species would be rare in the inner harbor and cities' shorelines.

Bald eagles are present throughout the cities' shorelines and have been observed perching on natural and human-made structures throughout the shoreline jurisdiction. They have also been observed near nesting sites throughout Grays Harbor, including on Rennie Island. Priority areas for peregrine falcons are designated along much of the Grays Harbor marine shoreline in Hoquiam. Common loons (Gavia inmer), a state sensitive species, are regularly observed foraging for fish in the cities' marines shorelines, including the Grays Harbor Reach. Other priority marine birds such as brown pelican (Pelecanus occidentalis), listed as endangered in the state, may occasionally enter the cities' shoreline areas during migration or foraging forays, although their presence is limited and regular concentrations are not mapped by WDFW.

The estuary area between State Route 109 and Bowerman Airport in Hoquiam is designated as priority area for waterfowl concentrations.

Although the species is not listed as sensitive, threatened, or endangered, great blue herons are a species strongly associated with shorelines, and breeding areas are designated priority areas in Washington State. An active heron rookery is located on Rennie Island.

There are approximately 2,386 acres of Peregrine Falcon habitat, 61 acres of Purple Martin habitat, 717 acres of Shorebird Concentration habitat, and 679 acres of Waterfowl Concentration habitat located within this reach.

2.03.04 REACH 15 - HOQUIAM RIVER

The Hoquiam River Reach is approximately 273 acres in area. Land cover is comprised of 37 percent open water, 21 percent low intensity development, 11 percent medium intensity development, 10 percent developed open space, five percent barren land, five percent high intensity development, five percent woody wetlands, three percent emergent herbaceous wetlands, two percent evergreen forest, and one percent herbaceous. A small amount (seven percent and 18 acres) of the Hoquiam River Reach is in public ownership.

A. Shoreline Characteristics

The Hoquiam River Reach extends to the north in the eastern portion of Hoquiam. The development intensity along the reach varies by shoreline, with the eastern bank having less development than the western bank. There are more modifications present along the western bank, which coincides with the industrial uses and development intensity.

B. Land Use

The primary upland land use in the Hoquiam River reach is industrial followed by residential, undeveloped, and commercial.

The zoning designations from HMC Chapter 10.03 found in the Hoquiam River Reach are provided in Table 2-25 below.

Table 2-25. Current Zoning Designations for the Hoquiam River Reach.

Description	Symbol	Percentage of Reach
Waterfront Overlay District	WF-1	37 %
Industrial		22%
High Density Residential	R2	16%
General Commercial	C1	16%
Downtown Commercial	C2	5%
Pedestrian Overlay District		3%
Natural Resources	NR	<1%

C. Existing Public Access

The Eighth Street Landing provides 120 feet of public access to the Hoquiam River, and includes picnic tables, a shelter, and a boat dock for fishing and river access. Riverside Dike Park serves as an access point for hiking trails along the river.

D. Shoreline Modifications

Table 2-26 lists the total length of dikes and levees for reaches where they are found in the available data, along with other shoreline modifications observed on aerial photographs in the course of doing reach functional assessments. Comprehensive information on shoreline modifications other than dikes and levees is not available for this reach.

Table 2-26. Hoquiam River Reach Shoreline Modifications.

Other Shoreline Modifications		
13,478 feet of dikes and/or levees		
1,449 feet of landfill		

Other Shoreline Modifications		
1,269 feet of rip rap		
13 tide gates		
4 partial road crossing blockages		

E. Ecological Functions

The Hoquiam River Reach is evaluated in two subreaches in the functional assessment because of the unequal development intensity present along the west and east banks. The west subreach of the Hoquiam River is ranked low on the functional assessment, primarily due to extensive levees in the lower portion (most of which are armored and hard shorelines), as well as impervious surface and poor vegetative conditions. Due to levee construction and fill, the entire subreach is disconnected permanently from nearly all of the remainder of its historical CMZ.

The east subreach of the Hoquiam River is comparatively less developed than the west subreach and therefore it likely provides a higher level of function. The levee is limited to the southern portion of the reach, while the northern portion has few shoreline modifications. However, due to levee construction and fill, the entire subreach is disconnected permanently from nearly all of the remainder of its historical CMZ. The reach has few wetlands present, which reduces the ecological functions provided by wetlands.

1. Geologically Hazardous Areas

Approximately 60 percent of the area within the Hoquiam River Reach is subject to moderate to high risk of liquefaction hazards based on the soil characteristics, and 54 percent of the reach is within the mapped Cascadia Scenario 1A seismic hazard area.

2. Flood Hazard Areas

The Hoquiam River Reach has 84 percent of its total area within the 100-year floodplain.

3. Wetlands

Approximately 16 acres of identified wetlands exist within the Hoquiam River Reach, comprising 6 percent of the reach's total area.

4. Streams

Instream priority habitats exist within the Hoquiam River Reach, and serve as areas where a combination of physical, biological, and chemical processes and conditions interact to provide functional life history requirements for instream fish and wildlife resources.

5. Other Fish and Wildlife Habitat Conservation Areas

The following fish have been identified within the Hoquiam River Reach, with their associated habitat type and length of documented presence listed on Table 2-27 below:

Table 2-27. Fish Species in the Grays Harbor Reach.

Fish Species	Habitat Type	Documented Presence
Chinook Salmon	Presence/Migration	12,103 ft.
Chum Salmon	Spawning	12,103 ft.
Coast Resident Cutthroat	Presence/Migration	12,281 ft.
Coho Salmon	Juvenile Rearing	12,103 ft.
Coho Salmon	Presence/Migration	542 ft.
Steelhead Trout	Spawning	178 ft.
Steelhead Trout	Presence/Migration	12,103 ft.

The lower estuarine waters of the Hoquiam River are a common foraging area for harbor seals. Bald eagles are likely present in this reach. There are approximately two acres of Peregrine Falcon habitat and eight acres of Purple Martin habitat located in the reach.

2.03.05 REACH 16 – LITTLE HOQUIAM RIVER

The Little Hoquiam River Reach is approximately 165 acres in area. Land cover is comprised of 46 percent woody wetlands, 33 percent evergreen forest, six percent low intensity development, five percent developed open space, four percent deciduous forest, four percent emergent herbaceous wetlands, one percent medium intensity development, and less than one percent of shrub/scrub and open water. Approximately 32 percent, or 53 acres, of the Little Hoquiam River Reach is in public ownership.

A. Shoreline Characteristics

The Little Hoquiam River Reach is located directly to the north of the city, and flows into the Hoquiam River. Although the majority of the reach is zoned for residential uses, it remains largely undeveloped. Few shoreline modifications that impact ecological functions are present in this reach.

B. Land Use

The predominant land uses in the Little Hoquiam River Reach are parks, open space, and undeveloped land. The zoning designations from the HMC Chapter 10.03 found in the Little Hoquiam River Reach are Low Density Residential (81 percent), Natural Resources (17

percent) and less than one percent of High Density Residential, Waterfront Overlay District, and Industrial.

C. Existing Public Access

The Little Hoquiam Boat Launch provides public access to the Little Hoquiam River, and includes a paved launch lane and 10 parking spaces. The boat launch covers 120 feet of shoreline frontage.

D. Shoreline Modifications

There are over 1,300 feet of levee and four tide gates in the Little Hoquiam River Reach.

E. Ecological Functions

The Little Hoquiam River scored the highest on the functional assessment among reaches in Hoquiam. Most of the reach is in the floodplain, well vegetated, and undeveloped, providing good habitat conditions for a variety of species.

1. Geologically Hazardous Areas

Approximately 61 percent of the area within the Little Hoquiam River Reach is subject to moderate to high risk of liquefaction hazard, and 54 percent of the reach is within the mapped Cascadia Scenario 1A seismic hazard area.

2. Flood Hazard Areas

The Little Hoquiam River Reach has 81 percent of its total area within the 100-year floodplain. The historical CMZ for the Little Hoquiam River extends from valley wall to valley wall, which for the lower portion of the reach is approximately between SR 109 and Endresen Road. The upper portion is wider, likely encompassing the mapped floodplain.

3. Wetlands

Approximately 38 acres of identified wetlands exist within the Little Hoquiam River Reach, comprising 23 percent of the reach's total area.

4. Streams

Instream priority habitats exist within the Little Hoquiam River Reach, and serve as areas where a combination of physical, biological, and chemical processes and conditions interact to provide functional life history requirements for instream fish and wildlife resources.

5. Other Fish and Wildlife Habitat Conservation Areas

The following fish have been identified within the Little Hoquiam River Reach, with their associated habitat type and length of documented presence listed in Tale 2-28 below:

Table 2-28. Fish Species in the Little Hoquiam River Reach.

Fish Species	Habitat Type	Documented Presence
Coast Resident Cutthroat	Presence/Migration	17,307 ft.
Coho Salmon	Presence/Migration	17,307 ft.
Steelhead Trout	Spawning	17,307 ft.

Olympic mudminnow (Novumbra hubbsi) presence is not well documented throughout the cities' shoreline jurisdictions, however their range includes all the cities' freshwater shorelines. Additionally, bald eagles are likely present in this reach.

3 REASONABLY FORESEEABLE DEVELOPMENT

3.01 CITIES OF ABERDEEN, COSMOPOLIS, AND HOQUIAM SHORELINE MASTER PROGRAM

This section provides a brief overview of the entire SMP and how it generally addresses the protection of ecological functions and processes from cumulative impacts. Revisions to the shoreline management policies and regulations were designed to improve protection of shoreline ecological functions and management of the resources identified in the SIC.

The SMP Guidelines include the following recommendations to help achieve no net loss of ecological functions:

- Restrict uses that are not water-dependent or preferred shoreline uses.
- Require that all future shoreline development, including water-dependent and preferred uses, be carried out in a manner that limits further degradation of the shoreline environment.
- Establish appropriate shoreline environment designations. The environment
 designations must reflect the findings of the SIC. A shoreline landscape that is relatively
 unaltered should be designated Urban Conservancy and protected from any use that
 would degrade the natural character of the shoreline.
- Require buffers and setbacks. Vegetated buffers and building setbacks from those buffers reduce the impacts of development in the shoreline environment.
- In all cases, require mitigation sequencing. The SMP must include regulations that require developers to follow mitigation sequencing: avoid impacts, minimize impacts, rectify impacts, reduce impacts over time, compensate for impacts, monitor impacts, and take corrective measures.
- Establish strong policies and regulations. Policies and regulations will define what type
 of development can occur in each shoreline environment designation, determine the
 level of review required through the type of shoreline permit, and set up mitigation
 measures and restoration requirements.

Measures described in Sections 3.01.01 and 3.01.05 below will implement the above recommendations, helping the cities achieve no net loss of shoreline ecological functions.

3.01.01 ENVIRONMENT DESIGNATIONS

The first level of protection provided by the SMP is the recognition of five different shoreline environment designation types in the city: Aquatic, High Intensity, Natural, Shoreline Residential, and Urban Conservancy. These environment designations were assigned based primarily on existing and proposed land uses, which implicitly encompasses differing levels of ecological functions and different probabilities and potentials for improvements of ecological functions, as well as the location of critical areas and their buffers. The designated area for each shoreline environment designation is outlined below.

New environment designations were developed based on a review of existing development patterns, biological and physical characteristics of the shoreline, and goals and aspirations of the communities as expressed through the city's Comprehensive Plan, and associated plans and regulations, and the SMP Guidelines (WAC 173-26-211). The four environment designations include either the upland property landward of the Ordinary High Water Mark (OHWM) or water areas lying waterward of the OHWM. The percentage of the shoreline jurisdictions each of the four shoreline

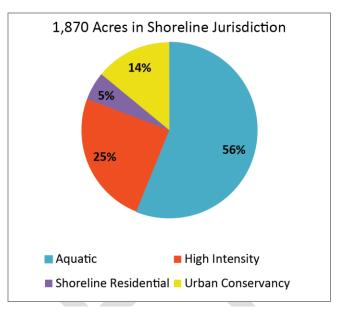


Figure 3-1. Shoreline Environment Designation Distribution - Aberdeen

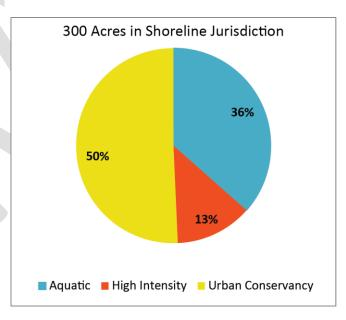


Figure 3-2. Shoreline Environment Designation Distribution - Cosmopolis

environment designations in each city is displayed in Figures 3-1 through 3-3.

A. Aquatic

The Aquatic shoreline environment designation consists of all lands waterward of the OHWM. The Aquatic shoreline environment designation is assigned to protect, restore, and manage the unique characteristics and resources of the areas waterward of the OHWM. All lands waterward of the OHWM in the cities is in the Aquatic shoreline environment designation.

B. High Intensity

The High Intensity shoreline environment designation consists of shoreline areas that currently support high intensity uses related to commerce or are suitable for high intensity non-water water-oriented uses. The purpose of the High Intensity shoreline environment designation is to provide for high intensity non-water-oriented commercial uses while protecting existing ecological functions and restoring ecological functions in areas that have been previously degraded.

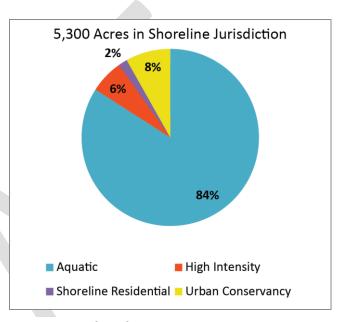


Figure 3-3. Shoreline Environment Designation Distribution - Hoquiam

The High Intensity shoreline environment designation is assigned

to the entirety of Reach 4: Fry Creek – Aberdeen, Reach 5: Grays Harbor North Bank, and Fry Creek – Hoquiam. It is also assigned to portions of Reach 2: Charley Creek, Reach 3: Chehalis River – Aberdeen, Reach 6: Grays Harbor South Bank, Reach 9: Wishkah River, Reach 10: Chehalis River – Cosmopolis, Reach 12: East Hoquiam River, Reach 14: Grays Harbor, Reach 15: Hoquiam River, and Reach 16: Little Hoquiam River.

C. Shoreline Residential

The Shoreline Residential shoreline environment designation consists of shoreline areas that are predominantly single-family residential development or are planned and platted for residential development. The Shoreline Residential shoreline environment designation is designed to provide for residential uses where necessary facilities for development can be provided. An additional purpose is to provide public access and recreational uses.

The Shoreline Residential shoreline environment designation is assigned to portions of Reach 6: Grays Harbor South Bank, Reach 9: Wishkah River, Reach 11: Mill Creek, Reach 12: East Hoquiam River, Reach 15: Hoquiam River, and Reach 16: Little Hoquiam River.

D. Urban Conservancy

The Urban Conservancy shoreline environment designation consists of those shorelines and shoreland areas that most closely match the following characteristics:

- 1. They are suitable for water-related or water-enjoyment uses;
- 2. Areas containing extensive forested and recreational uses;
- 3. They are open space, flood plain, wetland or wetland buffer, stream buffer or other sensitive areas that should not be more intensively developed;
- 4. They have the potential for development that is compatible with ecological restoration;
- Areas with existing non-water dependent shoreline development that will not be expanded;
- 6. They have potential for ecological restoration;
- 7. Areas that retain important ecological functions, even though partially developed; or
- 8. Newly annexed areas where there is no designation.

The purpose of the Urban Conservancy shoreline environment designation is to protect and restore ecological functions of open space and other sensitive lands where they exist in urban and developed settings, while allowing a variety of water-oriented uses and uses consistent with effective environmental management. The designation will provide for ecological protection and rehabilitation in relatively undeveloped shoreline areas anticipated for or containing existing agricultural, recreation, and open space uses and limited development suitable to lands characterized by ecological and flood hazard constraints.

The Urban Conservancy shoreline environment designation is assigned to the entirety of Reach 1: Aberdeen Lake, Reach 7: Newskah Creek, and Reach 8: Wedekind Confluence. It is also assigned to portions of Reach 2: Charley Creek, Reach 3: Chehalis River – Aberdeen, Reach 9: Wishkah River, Reach 10: Chehalis River – Cosmopolis, Reach 11: Mill Creek, Reach 14: Grays Harbor, Reach 15: Hoquiam River, and Reach 16: Little Hoquiam River.

3.01.02 GENERAL GOALS, POLICIES, AND REGULATIONS

The proposed SMP contains numerous policies, with supporting regulations intended to protect the ecological functions of the shoreline and maintain, at a minimum, the current level of function. Revisions to the shoreline management policies and regulations were designed to improve protection of shoreline ecological functions and management of the resources identified in the SIC. Major sections of the proposed SMP are referenced and summarized below.

- SMP Section 4.03: Critical Areas introduces critical area protections, which are further
 detailed in SMP Appendix 2: Critical Areas Regulations. Provisions of the cities' Critical
 Areas Ordinances (CAOs) that are not consistent with the SMA, 90.85 Revised Code of
 Washington (RCW) Chapter, and supporting WAC chapters, do not apply in the shoreline
 jurisdiction. Critical Area Regulations included in SMP Appendix 2: Critical Areas
 Regulations meet current Ecology standards for critical area protection.
- SMP Section 4.04: Environmental Impacts contains the mitigation sequence that applies to all development in the shoreline jurisdiction. This component of the SMP is critical to ensuring that no net loss of ecological function is achieved.
- SMP Section 4.05: Flood Hazard Management limits development within the floodway, floodplain, and CMZ.
- SMP Section 4.08: Vegetation Conservation contains regulations addressing plant clearing, earth grading, vegetation restoration, and invasive species control. This section now applies to the entire shoreline jurisdiction, regardless of whether a shoreline permit is required. In all shoreline areas, land clearing, grading, filling and alteration of natural drainage features and landforms is limited to the minimum necessary for development. Within all shoreline areas, tree removal is limited to the minimum necessary to accommodate proposed buildings, structures, and uses or to mitigate a hazard to life or property.

3.01.03 SPECIFIC SHORELINE USE PROVISIONS

The general policies and regulations in SMP Chapter 5 apply to all developments, uses, or activities in any shoreline environment designation in the shoreline jurisdiction.

 SMP Section 5.03: Allowed Shoreline Uses dictates what uses are allowed in the shoreline jurisdiction based on shoreline environment designation. Uses are prohibited that would harm ecologically sensitive areas.

- SMP Section 5.04.02: Shoreline Buffers establishes buffers and shoreline structural setbacks. Shoreline buffers are naturally vegetated areas located upland from the OHWM that protect the ecological functions of the shoreline and help to ensure no net loss of ecological function occurs. The section:
 - Limits the removal of vegetation in the shoreline buffer;
 - Specifies permitted uses in the shoreline buffer;
 - Requires all uses and developments implement the mitigation sequence found in SMP Section 4.04;
 - Establishes shoreline buffer widths and shoreline structural setbacks based on use and shoreline environment designation; and
 - Contains provisions for shoreline buffer reduction provided certain qualifications are met.
- SMP Section 5.07: Boating Facilities regulates piers, docks, and boat launches.
 Regulations are designed to protect aquatic resources.

3.01.04 SHORELINE MODIFICATION PROVISIONS

Shoreline modifications are generally related to construction of a physical element such as a dike, breakwater, dredged basin, or fill, but they can include other actions such as clearing, grading, application of chemicals, or significant vegetation removal. Shoreline modifications usually are undertaken in support of or in preparation for a shoreline use; for example, fill (shoreline modification) required for a cargo terminal (industrial use) or dredging (shoreline modification) to allow for a marina (boating facility use). See Tables 6-1 of the Aberdeen, Cosmopolis, and Hoquiam SMP for allowable shoreline modification activities within each of the shoreline environment designations.

SMP Chapter 6 contains shoreline modification policies and regulations.

- SMP Section 6.01: Introduction establishes allowable shoreline modification activities within each of the shoreline environments.
- SMP Section 6.03: Breakwaters, Groins, Jetties, and Weirs discourages the use of bulkheads or similar hard shoreline stabilization measures to support development. All new shoreline developments are required to be located and designed to prevent or minimize the need for shoreline modification activities.

- SMP Section 6.04: Clearing, Grading, and Fill limits these development activities to the
 minimum extent necessary and provides specific instances when they are permitted in
 wetlands, floodways, or CMZs. The section establishes provisions to regulate
 speculative clearing and grading, require mitigation, and regulate these activities within
 wetlands, among other protective provisions.
- SMP Section 6.08: Shoreline Stabilization contains numerous protective regulations including requirements that new development on steep or unstable slopes shall be set back sufficiently to ensure that shoreline stabilization will not be needed during the life of the building or structure.

3.01.05 RESTORATION PLAN

The cities have identified several potential restoration opportunities that would assist in restoring shoreline processes and functions along the shorelines of the cities. Detailed descriptions of the projects identified by the cities are included in the Restoration Plan.

In Aberdeen, restoration opportunities include targeting and replacing aging infrastructure, such as culverts, tide gates, and bridges, in Charley Creek, Fry Creek, Stewart Creek, and Wilson Creek. This would enable fish access. Additionally, removal of creosote-treated piles in the Wishkah River and Grays Harbor are identified as a restoration opportunity.

The removal of the Mill Creek dam in Cosmopolis in conjunction with regarding the stream channel and placing streambed gravel suitable for spawning is the primary restoration opportunity identified.

The Restoration Plan identifies opportunities in Hoquiam where the Grays Harbor shoreline could be restored, including Adams Street and Moon Island Road.

3.02 CITY OF ABERDEEN

3.02.01 REACH 1 – ABERDEEN LAKE

According to the SMP Guidelines, the CIA should evaluate the reasonably foreseeable future development and use of the shoreline that is likely to occur based upon the proposed shoreline environment designations within the planning period. The planning period for the SMP is 20 years. Information in the following sections is drawn primarily from the SIC prepared for the cities.

A. Patterns of Shoreline Activity

The Aberdeen Lake Reach consists of Aberdeen Lake (52 acres). The Aberdeen Lake Reach contains six parcels totaling 580 acres. Two parcels have some form of development located on them. Four parcels are vacant. All six parcels are protected from development by public or conservation group ownership, conservation easements, or similar mechanisms.

B. Development Potential

The area is used for recreation and serves as a destination for fishing, swimming, and boating. Future development within this reach not related to the city's current use of the park is unlikely. A WDFW fish hatchery is located adjacent to the dam. In the Comprehensive Park Plan, the city has identified expansion opportunities at Lake Aberdeen, which would allow for more access to the lake. Long-term plans for Lake Aberdeen include adding tent camping areas and a native/interpretive trail around the lake. It should be assumed that the existing recreational opportunities will continue.

3.02.02 REACH 2 – CHARLEY CREEK

The Charley Creek Reach consists entirely of Industrial zoned land. The majority of this reach is undeveloped forested wetland and riparian areas.

A. Patterns of Shoreline Activity

The Charley Creek Reach contains five parcels, as shown in Table 3-1. Of these parcels, two are vacant. No parcels are protected from development by public or conservation group ownership, conservation easements, or similar mechanisms. Both vacant parcels are designated as the High Intensity shoreline environment designation and lie on the north portion of the reach, which has significant impervious surface coverage.

Table 3-1. Vacant and Developed Parcels in the Charley Creek Reach.

Charley Creek	Number of Parcels	Area in Acres
Vacant	2	8
Developed	3	24
Total	5	32

B. Development Potential

1. Commercial, Industrial, and Utility Development

The Charley Creek Reach contains five parcels zoned I (Industrial). Of these parcels, two are vacant. New development in this reach is limited by the presence of wetlands.

2. Recreational Development

The Charley Creek Reach contains no parcels zoned for recreational development, and recreational development is unlikely.

3. Shoreline Modifications

Additional shoreline modification or stabilization measures in the Charley Creek Reach are unlikely.

4. Boating Facilities

Ongoing use and maintenance of the Aberdeen Ramp concrete boat launch should be expected over the 20-year planning horizon.

3.02.03 REACH 3 – CHEHALIS RIVER - ABERDEEN

The Chehalis River - Aberdeen Reach zoning consists of Industrial (79 acres), Single Family Residential (26 acres), Waterfront Development (21 acres), Commercial/Residential (2 acres), Light Industrial (1 acres) and General Commercial (1 acre). Industrial areas in this reach are largely developed and it will remain in industrial use unless changes in the adopted zoning code are made.

A. Patterns of Shoreline Activity

The Chehalis River – Aberdeen Reach contains 213 parcels, as shown in Table 3-2. Of these parcels, 169 are vacant.

Table 3-2. Vacant and Developed Parcels in the Chehalis River - Aberdeen Reach.

Chehalis River - Aberdeen	Number of Parcels	Area in Acres
Vacant	169	184
Developed	44	62
Total	213	246

B. Development Potential

1. Residential Development

The Chehalis River - Aberdeen Reach contains 123 parcels zoned either RS or RM (Single Family Residential or Multiple Family Residential), as shown in Table 3-3. The vacant parcels are located in a large wetland associated with Mill Creek. Future development will have to comply with the critical areas regulations found in SMP Appendix 2.

Table 3-3. Vacant and Developed Residential Parcels in the Chehalis River - Aberdeen Reach.

Chehalis River - Aberdeen	Number of Parcels	Area in Acres
Vacant	107	46
Developed	16	4
Total	123	50

2. Commercial, Industrial, and Utility Development

The Chehalis River - Aberdeen contains 71 parcels zoned CG, CR, I, or LI (General Commercial, Commercial/Residential, Industrial, or Light Industrial). Of these parcels, 55 are vacant. Several large undeveloped parcels are the site of former Weyerhaeuser mill operations. There is potential for new commercial or industrial development to locate on the vacated properties.

3. Waterfront Development

The Chehalis River - Aberdeen Reach contains 19 parcels zoned WD (Waterfront Development), as shown in Table 3-4. According to the city of Aberdeen Comprehensive Plan, the Waterfront Development area should encourage the appropriate redevelopment of under-utilized and vacant waterfront areas suitable for a mix of uses. Because of the unique opportunities provided by access to shorelines of statewide significance, special provisions are included to encourage compatibility among these various uses. New waterfront development or redevelopment may occur in the 20-year planning horizon.

Table 3-4. Vacant and Developed Waterfront Development Parcels in the Chehalis River - Aberdeen Reach.

Chehalis River - Aberdeen	Number of Parcels	Area in Acres
Vacant	7	10
Developed	12	24
Total	19	34

4. Recreational Development

Recreational development may occur in this reach over the 20-year planning horizon. The city's Comprehensive Park Plan states that the city plans to pursue funding sources to extend the East Aberdeen Waterfront Walkway from the South Aberdeen Boat Launch to the Chehalis River Bridge. For Morrison Riverfront Park, the city plans to pursue funding sources to fund the construction of a floating fishing dock.

5. Shoreline Modifications

The city has determined that a boat launch could potentially be developed on the south shore of the Chehalis River. The site is an undeveloped street right-of-way that the city owns. It has been used as an unimproved and unmaintained boat launch site for many years. The boat launch would only allow space for a 24-foot-wide roadway and a parking area for up to 26 vehicle/trailer units.

6. Development by Shoreline Environment Designation

There are 168 vacant parcels totaling 185 acres intersecting the shoreline jurisdiction, as shown in Table 3-5. Development potential exists in both the Urban Conservancy and High Intensity shoreline environment designations. Several of the parcels listed as vacant have had mill-related structures removed. Redevelopment on these parcels may occur within the 20-year planning horizon, however it will be dependent on economic factors.

Table 3-5. Development Potential by Shoreline Environment Designation in the Chehalis River - Aberdeen Reach.

Shoreline Environment Designation	Number of Vacant Parcels	Area in Acres
Urban Conservancy	116	47
High Intensity	52	138
Total	168	185

3.02.04 REACH 4 – FRY CREEK - ABERDEEN

The Fry Creek - Aberdeen Reach zoning consists of Industrial (18 acres) and Light Industrial (3 acres). The area is highly developed; and due to limited industrial land within the city, it will likely remain in this designation.

A. Patterns of Shoreline Activity

The Fry Creek - Aberdeen Reach contains six parcels, as shown in Table 3-6. Seven parcels are owned by the Port of Grays Harbor and Washington State Department of Transportation (WSDOT).

Table 3-6. Vacant and Developed Parcels in the Fry Creek - Aberdeen Reach.

Fry Creek - Aberdeen	Number of Parcels	Area in Acres
Vacant	8	8
Developed	3	112
Total	11	120

B. Development Potential

1. Residential Development

The Fry Creek - Aberdeen Reach is located in an industrial area and contains no residential parcels. No future residential development is anticipated.

2. Commercial, Industrial, and Utility Development

The Fry Creek - Aberdeen Reach contains 11 parcels zoned I, or LI (Industrial, or Light Industrial). Of these parcels, eight are vacant. In this instance, the vacant parcels contain no structures but contain active port-related uses. Future use should be anticipated over the 20-year planning horizon.

3. Recreational Development

Recreational development is unlikely in this reach due to the presence of port-related industrial uses.

4. Shoreline Modifications

Potential for shoreline stabilization construction or modification measures are unknown at this time. It should be assumed that existing modifications and shoreline stabilization measures will be maintained to support existing industrial uses.

5. Development by Shoreline Environment Designation

There are eight vacant parcels totaling eight acres intersecting the shoreline jurisdiction. Vacant parcels are currently used for the SR 520 Pontoon Construction and uses associated with Port of Grays Harbor Terminal 4. Continuing use or redevelopment should be expected.

3.02.05 REACH 5 – GRAYS HARBOR NORTH BANK

The Grays Harbor North Bank Reach zoning consists of Industrial (46 acres) and Light Industrial (16 acres). Unless changes in the adopted zoning code are made, this area will likely remain as industrial.

A. Patterns of Shoreline Activity

The Grays Harbor North Bank Reach contains 30 parcels, as shown in Table 3-7. Of these parcels, 17 are vacant. Five parcels are publicly owned.

Table 3-7. Vacant and Developed Parcels in the Grays Harbor North Bank Reach.

Grays Harbor North Bank	Number of Parcels	Area in Acres
Vacant	17	84
Developed	13	145
Total	30	229

B. Development Potential

1. Residential Development

The Grays Harbor North Bank Reach contains one parcel zoned RS (Single Family Residential). The parcel is already developed, and future residential development within the shoreline jurisdiction should not be expected.

2. Commercial, Industrial, and Utility Development

The Grays Harbor North Bank Reach contains 30 parcels zoned I, or LI (Industrial, or Light Industrial), as shown in Table 3-8. While some commercial capacity exists, most of the commercial, industrial, and utility land contains active port uses, including the Port of Grays Harbor Terminal 4.

Table 3-8. Vacant and Developed Commercial Parcels in the Grays Harbor North Bank Reach.

Grays Harbor North Bank	Number of Parcels	Area in Acres
Vacant	17	84
Developed	12	143
Total	29	227

3. Recreational Development

There are preliminary plans for a Downtown Water Front Park that would be partially located in this reach. The land where the park is planned is in private ownership and funding for the project has not been secured. However, further development of the park concept should be anticipated over the 20-year planning horizon.

4. Shoreline Modifications

Shoreline stabilization data for this reach is limited. It is not possible to forecast changes to shoreline modifications at this time.

5. Development by Shoreline Environment Designation

There are 17 vacant parcels totaling 84 acres intersecting the shoreline jurisdiction. As stated previously, there is capacity for development and/or redevelopment in this reach. New development will likely occur on Port of Grays Harbor property and/or the properties identified for the Downtown Waterfront Park, and the extent of development will depend on economic factors.

3.02.06 REACH 6 – GRAYS HARBOR SOUTH BANK

The Grays Harbor South Bank Reach zoning consists of Industrial (356 acres), Single Family Residential (27 acres), Light Industrial (8 acres), Commercial/Residential (7 acres), and General Commercial (2 acres). The area is predominately zoned for Industrial use, and much of the undeveloped land within the reach falls into this designation. While the area has some residential development, the levee, existing public access, and estuarine wetlands present may deter additional development.

A. Patterns of Shoreline Activity

The Grays Harbor South Bank Reach contains 134 parcels, as shown in Table 3-9. Twenty-three parcels are owned by public agencies.

Table 3-9. Vacant and Developed Parcels in the Grays Harbor South Bank Reach.

Grays Harbor South Bank	Number of Parcels	Area in Acres
Vacant	68	468
Developed	66	68
Total	134	536

B. Development Potential

1. Residential Development

The Grays Harbor South Bank Reach contains 81 parcels zoned either RS or RM (Single Family Residential or Multiple Family Residential), as shown in Table 3-10. Future development within this reach will likely include residential development on vacant lots. Due to the presence of wetlands on many undeveloped lots, future development will be required to comply with SMP Appendix 2: Critical Areas Regulations.

Table 3-10. Vacant and Developed Residential Parcels in the Grays Harbor South Bank Reach.

Grays Harbor South Bank	Number of Parcels	Area in Acres
Vacant	26	20
Developed	55	29
Total	81	49

2. Commercial, Industrial, and Utility Development

The Grays Harbor South Bank Reach contains 11 parcels zoned CG, CR, I, or LI (General Commercial, Commercial/Residential, Industrial, or Light Industrial). There are no vacant parcels. The Grays Harbor South Bank Reach contains detention ponds, which are located adjacent to Grays Harbor and limit future development.

3. Recreational Development

Minor recreational development may occur in this reach over the 20-year planning horizon. The city's Comprehensive Park Plan states that the city plans to pursue funding sources to extend the East Aberdeen Waterfront Walkway from the South Aberdeen Boat Launch to the Chehalis River Bridge.

4. Shoreline Modifications

Shoreline stabilization data for this reach is limited. The banks of this reach are not as heavily modified as in the Grays Harbor North Bank Reach. It is not possible to forecast changes to shoreline modifications at this time.

5. Boating Facilities

Opportunities for boating facilities have not been identified in this reach for the 20-year planning horizon.

6. Development by Shoreline Environment Designation

There are 68 vacant parcels totaling 469 acres intersecting the shoreline jurisdiction, as shown in Table 3-11. Private development potential exists primarily in the Shoreline Residential shoreline environment designation, however public development could occur in the High Intensity shoreline environment designation, particularly on Port of Grays Harbor owned land.

Table 3-11. Development Potential by Shoreline Environment Designation in the Grays Harbor South Bank Reach.

Shoreline Environment Designation	Number of Vacant Parcels	Area in Acres
Shoreline Residential	31	26
High Intensity	37	443
Total	68	469

3.02.07 REACH 7 – NEWSKAH CREEK

The Newskah Creek Reach contains three parcels (52 acres) zoned Industrial (I). Of these parcels, two are vacant. The area adjacent to the reach is currently being developed as an athletic center and as such, it will likely not see any future developments due to deed restrictions and conservation easements that protect it as a mitigation site for wetland impacts associated with utility work at Stafford Creek Prison.

3.02.08 REACH 8 – WEDEKIND CONFLUENCE

The Wedekind Confluence Reach zoning consists of Industrial (39 acres). This reach, at the confluence of the Wynoochee River and Wedekind Creek, has little expected development other than maintenance of the utility plant.

A. Patterns of Shoreline Activity

The Wedekind Confluence Reach contains five parcels, as shown in Table 3-12. All of the parcels are within the Urban Conservancy shoreline environment designation. One large parcel (136.5 acres) contains the city's water diversion facility. Two parcels are protected from development by public or conservation group ownership, conservation easements, or similar mechanisms. As stated previously, future development in this reach is very limited.

Table 3-12. Vacant and Developed Parcels in the Wedekind Confluence Reach.

Wedekind Confluence	Number of Parcels	Area in Acres
Vacant	2	13
Developed	3	187
Total	5	200

3.02.09 REACH 9 – WISHKAH RIVER

The Wishkah River Reach zoning consists of Multiple Family Residential (73 acres), Single Family Residential (38 acres) and Waterfront Development (18 acres), Light Industrial (2 acres) and General Commercial (2 acres).

A. Patterns of Shoreline Activity

The Wishkah River Reach contains 404 parcels, as shown in Table 3-13. Thirty-seven parcels are publicly owned.

Table 3-13. Vacant and Developed Parcels in the Wishkah River Reach.

Wishkah River	Number of Parcels	Area in Acres
Vacant	202	112
Developed	202	94
Total	404	206

B. Development Potential

1. Residential Development

The Wishkah River Reach contains 264 parcels zoned either RS or RM (Single Family Residential or Multiple Family Residential), as shown in Table 3-14. Future residential development within this reach will likely include infill on vacant parcels scatted throughout the reach. The intensity of development will depend on market conditions, although it is not expected to increase in intensity from past development patterns.

Future development will be limited by the presence of wetlands, particularly in the northern portion of the reach.

Table 3-14. Vacant and Developed Residential Parcels in the Wishkah River Reach.

Wishkah River	Number of Parcels	Area in Acres
Vacant	115	100
Developed	149	80
Total	264	180

2. Commercial, Industrial, and Utility Development

The Wishkah River Reach contains 13 developed parcels zoned CG or LI (General Commercial or Light Industrial). Commercial development in this reach is limited to redevelopment.

3. Waterfront Development

The Wishkah River Reach contains 40 developed parcels zoned WD (Waterfront Development). Redevelopment may occur on these parcels within the 20-year planning horizon.

4. Recreational Development

There are no parcels zoned for recreational development, although there are existing recreational opportunities within this reach. Plans for this reach are unknown at this time.

5. Shoreline Modifications

Shoreline stabilization data for this reach is limited. It is not possible to forecast changes to shoreline modifications at this time.

6. Boating Facilities

Opportunities for new boating facilities have not been identified in this reach. There is the possibility for construction new docks associated with single-family residential uses. Based on past development patterns, the demand for docks is not anticipated to be high. On the other hand, removal of derelict docks or pilings may occur in the 20-year planning horizon.

7. Development by Shoreline Environment Designation

There are 196 vacant parcels totaling 112 acres intersecting the shoreline jurisdiction, as shown in Table 3-15. Development potential exists primarily in the Shoreline Residential

and High Intensity shoreline environment designations. Areas within the Urban Conservancy shoreline environment designation are dominated by wetlands, and development would have to comply with applicable critical areas regulations found in SMP Appendix 2.

Table 3-15. Development Potential by Shoreline Environment Designation in the Wishkah River Reach.

Shoreline Environment Designation	Number of Vacant Parcels	Area in Acres
Urban Conservancy	28	70
Shoreline Residential	87	32
High Intensity	81	10
Total	196	112

3.03 CITY OF COSMOPOLIS

3.03.01 REACH 10 – CHEHALIS RIVER - COSMOPOLIS

The Chehalis River - Cosmopolis Reach zoning consists of Manufacturing (101 acres), with some Public Reserve (25 acres), and Waterfront Use (11 acres). The north side of the river is largely undeveloped; however, it is almost entirely surge-plain wetlands and tidal channels making future development in this area unlikely.

A. Patterns of Shoreline Activity

The Chehalis River - Cosmopolis Reach contains 40 parcels, as shown in Table 3-16. Six parcels are publicly owned and may be protected from development by public or conservation group ownership, conservation easements, or similar mechanisms.

Table 3-16. Vacant and Developed Parcels in the Chehalis River - Cosmopolis Reach.

Chehalis River - Cosmopolis	Number of Parcels	Area in Acres
Vacant	31	230
Developed	9	38
Total	40	268

B. Development Potential

1. Commercial, Industrial, and Utility Development

The Chehalis River - Cosmopolis Reach contains 10 parcels zoned M or MU (Manufacturing or Multiple Use), as shown in Table 3-17. Vacant parcels include the undevelopable wetland areas in the northern portion of the reach. While some commercial and industrial capacity exists, most of the reach is associated with the Cosmo Specialty Fibers mill. Ongoing use or redevelopment of this site should be anticipated over the 20-year planning horizon.

Table 3-17. Vacant and Developed Commercial Parcels in the Chehalis River-Cosmopolis Reach.

Chehalis River - Cosmopolis	Number of Parcels	Area in Acres
Vacant	8	192
Developed	2	36
Total	10	228

2. Waterfront Development

The Chehalis River - Cosmopolis Reach contains 23 parcels (9 acres) zoned Waterfront Use District (WUD). Of these parcels, 16 (7 acres) are vacant. The Waterfront Use District is a classification to provide the opportunity and reserve space for water-related activities that can benefit from Cosmopolis' waterfront location and to protect the allowed uses from incompatible activities, thereby encouraging the continued development of water-oriented, water-related, and water enjoyment uses within Cosmopolis, and uses that are compatible with those uses and foster a vibrant waterfront.

3. Recreational Development

The Chehalis River – Cosmopolis Reach contains three vacant parcels (30 acres) zoned Public Reserve (PR). Of these parcels, all are unimproved and contain a public park. Development potential is therefore limited.

4. Shoreline Modifications

It is not possible to forecast changes or additions to the exiting levee and shoreline armoring at this time.

5. Boating Facilities

Ongoing use and maintenance of the Weyerhaeuser Boat Ramp should be anticipated over the 20-year planning horizon.

6. Development by Shoreline Environment Designation

There are 31 vacant parcels totaling 230 acres intersecting the shoreline jurisdiction, as shown in Table 3-18. Development potential exists primarily in the High Intensity shoreline environment designation. The Urban Conservancy shoreline designation contains undeveloped areas with wetlands that have a very low potential to develop.

Table 3-18. Development Potential by Shoreline Environment Designation in the Chehalis River – Cosmopolis Reach.

Shoreline Environment Designation	Number of Vacant Parcels	Area in Acres
Urban Conservancy	9	134
High Intensity	22	96
Total	31	230

3.03.02 **REACH 11 – MILL CREEK**

The Mill Creek Reach zoning consists of Mixed Use (35 acres), Medium Density Residential (8 acres), and Public Reserve (<1 acre). The area designated Mixed Use is covered by woody wetlands and may not be ideal for future development.

A. Patterns of Shoreline Activity

The Mill Creek Reach contains 36 parcels, as shown in Table 3-19. Eleven parcels are publicly owned or protected from development.

Table 3-19. Vacant and Developed Parcels in the Mill Creek Reach.

Mill Creek	Number of Parcels	Area in Acres
Vacant	30	36
Developed	6	8
Total	36	44

B. Development Potential

1. Residential Development

The Mill Creek Reach contains 18 parcels (8 acres) zoned Medium Density Residential (R57). Of these parcels, 16 (7 acres) are vacant. Future development within this reach will be constrained by the presence of FEMA floodway and wetlands.

2. Commercial, Industrial, and Utility Development

The Mill Creek Reach contains 16 parcels (39 acres) zoned Multiple Use (MU). Of these parcels, 13 (33 acres) are vacant. While some commercial capacity exists, future development within this reach will be constrained by the presence of FEMA floodway and wetlands.

3. Recreational Development

The Mill Creek Reach contains two parcels (23 acres) zoned PR (Public Reserve). These parcels contain public recreation amenities. Future development within the shoreline jurisdiction is unlikely, as the parcels are large and development could occur outside of the shorelands.

4. Shoreline Modifications

It is not anticipated that the extent of shoreline stabilization will increase in this reach. The removal of the Mill Creek dam is identified as a restoration opportunity. If anything, shoreline modifications will decrease in this reach within the 20-year planning horizon.

5. Development by Shoreline Environment Designation

There are 30 vacant parcels totaling 36 acres intersecting the shoreline jurisdiction. All parcels are within the Urban Conservancy shoreline environment designation. Development potential is limited due to constraints such as the FEMA Floodway, 100-year floodplain, and wetlands.

3.04 CITY OF HOQUIAM

3.04.01 REACH 12 – EAST HOQUIAM RIVER

The East Hoquiam River Reach zoning consists of High Density Residential (29 acres) and Industrial (14 acres). This reach is relatively developed, and it includes one large plywood manufacturing plant. Future industrial development within this reach could occur south of the plywood manufacturing plant. The residential areas within this reach are built out; and as such, it is unlikely that there would be any high-density residential development in the future.

A. Patterns of Shoreline Activity

The East Hoquiam River Reach contains 31 parcels, as shown in Table 3-20.

Table 3-20. Vacant and Developed Parcels in the East Hoquiam River Reach.

East Hoquiam River	Number of Parcels	Area in Acres
Vacant	12	63
Developed	19	22
Total	31	85

B. Development Potential

1. Residential Development

The East Hoquiam River Reach contains 25 parcels zoned either Low Density Residential or High Density Residential (R1 or R2), as shown in Table 3-21. However, of the seven vacant parcels, three are large lots accounting for 31 acres that appear to be nearly completely covered in wetlands. Future development within this reach will likely be limited and occur on smaller infill lots.

Table 3-21. Vacant and Developed Residential Parcels in the East Hoquiam River Reach.

East Hoquiam River	Number of Parcels	Area in Acres
Vacant	7	40
Developed	18	18
Total	25	58

2. Commercial, Industrial, and Utility Development

The East Hoquiam River Reach contains six parcels (27 acres) zoned Industrial (I). Of these parcels, five are vacant. Some commercial capacity exists on the southern portion of the reach, but future development is dependent upon market demand.

3. Recreational Development

There are no parcels zoned for recreational development. Plans for this reach are unknown at this time.

4. Shoreline Modifications

Shoreline stabilization data for this reach is limited. It is not possible to forecast changes to shoreline modifications at this time.

5. Development by Shoreline Environment Designation

There are 12 vacant parcels totaling 63 acres intersecting the shoreline jurisdiction. Forty acres are designated Shoreline Residential and 23 acres are designated High Intensity. Development potential exists primarily in the High Intensity shoreline environment designation.

3.04.02 REACH 13 – FRY CREEK - HOQUIAM

The Fry Creek - Hoquiam Reach zoning consists of Industrial (26 acres). This area is highly developed. Any future development within this reach would be industrial in nature as that is the most suitable land use for this reach.

A. Patterns of Shoreline Activity

The Fry Creek – Hoquiam Reach contains five parcels (113 acres). All of these parcels are developed. Three of the parcels are owned by the Port of Grays Harbor.

B. Development Potential

1. Residential Development

The Fry Creek - Hoquiam Reach does not contain any residential development.

2. Commercial, Industrial, and Utility Development

The Fry Creek - Hoquiam Reach contains five parcels zoned Industrial (I). All parcels are developed with industrial uses.

3. Recreational Development

There is no recreational development in this reach, and future development potential is limited due to the industrial nature of the area.

4. Shoreline Modifications

The Fry Creek channel is heavily modified. Future modification is unlikely.

5. Development by Shoreline Environment Designation

There are no vacant parcels in this reach. Redevelopment is possible, particularly on the privately owned parcels. All of the parcels are designated High Intensity, and commercial or industrial uses should be expected in this reach over the 20-year planning horizon.

3.04.03 REACH 14 - GRAYS HARBOR

The Grays Harbor Reach zoning consists of Industrial (298 acres), Natural Resources (274 acres) and Low Density Residential (41 acres). Forty acres of this reach are included in the Waterfront Overlay District. While there is a significant portion of Natural Resource designated land within this reach, it is entirely on Rennie Island, which would likely not be subject to development pressure. The Industrial areas within this reach are largely built out and they include the airport and port activities. Any future development activity within this reach would likely be industrial in nature as that is the most suitable land use for this reach.

A. Patterns of Shoreline Activity

The Grays Harbor Reach contains 59 parcels, as shown in Table 3-22. Twenty-three parcels are publicly owned.

Table 3-22. Vacant and Developed Parcels in the Grays Harbor Reach.

Grays Harbor	Number of Parcels	Area in Acres
Vacant	46	1,517
Developed	13	842
Total	59	2,359

B. Development Potential

1. Residential Development

The Grays Harbor Reach contains 11 parcels zoned either Low Density Residential or High Density Residential (R1 or R2), as shown in Table 3-23. Future development is unlikely as the residential zoned parcels are part of the Grays Harbor National Wildlife Refuge.

Table 3-23. Vacant and Developed Residential Parcels in the Grays Harbor Reach.

Grays Harbor	Number of Parcels	Area in Acres
Vacant	10	384
Developed	1	20
Total	11	404

2. Commercial, Industrial, and Utility Development

The Grays Harbor Reach contains 33 parcels (1,097 acres) zoned Industrial. Of these parcels, 10 (291 acres) are vacant. While industrial capacity exists, particularly on the vacant Anderson Middleton site, most of development will likely occur outside of the shoreline jurisdiction. Lots within this reach are large, allowing for flexible site design.

3. Recreational Development

Recreational uses in this reach are passive and associated with the Grays Harbor National Wildlife Refuge. Recreational uses will continue over the 20-year planning horizon.

4. Shoreline Modifications

Shoreline stabilization data for this reach is limited. It is not possible to forecast changes to shoreline modifications at this time.

5. Development by Shoreline Environment Designation

There are 44 vacant parcels totaling 1,490 acres intersecting the shoreline jurisdiction, as shown in Table 3-24. Development and redevelopment potential exists primarily in the High Intensity shoreline environment designation, particularly on parcels owned by the Port of Grays Harbor. As state previously, vacant parcels in this reach are large and development may occur outside of the shoreline jurisdiction.

Table 3-24. Development Potential by Shoreline Environment Designation in the Grays Harbor Reach.

Shoreline Environment Designation	Number of Vacant Parcels	Area in Acres
Urban Conservancy	17	768
High Intensity	27	722
Total	44	1,490

3.04.04 REACH 15 – HOQUIAM RIVER

The Hoquiam River Reach zoning consists of Industrial (48 acres), High Density Residential (37 acres), General Commercial (36 acres), Downtown Commercial (11 acres), and Natural Resources (2 acres). Eighty-four acres of this reach are included in the Waterfront Overlay District and seven acres are included in the Pedestrian Overlay District. Most of the land within this reach is developed. A few barren or platted areas exist, posing a potential for some development within this reach. However, due to the wetlands, this area may not be ideal for High Density development; and any other type of development would require changes in the adopted zoning code.

A. Patterns of Shoreline Activity

The Hoquiam River Reach contains 245 parcels, as shown in Table 3-25.

Table 3-25. Vacant and Developed Parcels in the Hoquiam River Reach.

Hoquiam River	Number of Parcels	Area in Acres
Vacant	114	194
Developed	131	84
Total	245	278

B. Development Potential

1. Residential Development

The Hoquiam River Reach contains 109 parcels (96 acres) zoned High Density Residential (R2). Of these parcels, 43 (68 acres) are vacant. Future development within this reach is dependent on market conditions and it will likely include residential infill development.

2. Commercial, Industrial, and Utility Development

The Hoquiam River Reach contains 121 parcels (130 acres) zoned General Commercial, Downtown Commercial, or Industrial (C1, C2, or I). Of these parcels, 63 (83 acres) are vacant. Commercial capacity exists and is dependent on market factors.

3. Recreational Development

There are existing recreational opportunities within this reach including the Eighth Street Landing and Riverside Dike Park. The city also recommends in its Comprehensive Plan that two waterfront properties located in Hoquiam River Reach along Levee Street and totaling approximately 5 acres be acquired. The properties currently include a boat launch and park. Once acquired, the city plans to upgrade the boat launch facility to include a paved launch as well as a boarding ramp that would be ADA accessible to passengers. Capacity for up to 30 vessels to be moored would also be added to the site.

4. Shoreline Modifications

Shoreline stabilization data for this reach is limited. It is not possible to forecast changes to shoreline modifications at this time.

5. Boating Facilities

The city is in the process of upgrading the boat launch near 9th Street and Levee Street with access to the Hoquiam River. Plans for new boating facilities beyond this addition are unknown at this time. Existing derelict piers, docks, and pilings within this reach may be removed over the 20-year planning horizon.

6. Development by Shoreline Environment Designation

There are 114 vacant parcels totaling 194 acres intersecting the shoreline jurisdiction, as shown in Table 3-26. Development potential exists primarily in the Shoreline Residential and High Intensity shoreline environment designations. Land within the Urban Conservancy shoreline environment designation is limited.

Table 3-26. Development Potential by Shoreline Environment Designation in the Hoquiam River Reach.

Shoreline Environment Designation	Number of Vacant Parcels	Area in Acres
Urban Conservancy	2	19
Shoreline Residential	39	68
High Intensity	73	107
Total	114	194

3.04.05 REACH 16 – LITTLE HOQUIAM RIVER

The Little Hoquiam River Reach zoning consists of Low Density Residential (98 acres), Natural Resources (21 acres), High Density Residential (1 acre), and Industrial (0.5 acres). Most of this reach is covered by heavy forests and wetlands and it would not likely see any development in the future.

A. Patterns of Shoreline Activity

The Little Hoquiam River Reach contains 34 parcels, as shown in Table 3-27. Ten parcels are publicly owned.

Table 3-27. Vacant and Developed Parcels in the Little Hoquiam River Reach.

Little Hoquiam River	Number of Parcels	Area in Acres
Vacant	21	1,112
Developed	13	33
Total	34	1,145

B. Development Potential

1. Residential Development

The Little Hoquiam River Reach contains 31 parcels (639 acres) zoned either Low Density Residential or High Density Residential (R1 or R2). Of these parcels, 19 (607 acres) are

vacant. Future development within this reach will likely include residential infill on small vacant lots in the western portion of the reach.

2. Commercial, Industrial, and Utility Development

The Little Hoquiam River Reach contains one developed parcel (less than one acre) zoned Industrial (I). Future development is unlikely.

3. Recreational Development

Plans for recreational development in this reach are unknown at this time.

4. Shoreline Stabilization

Shoreline stabilization data for this reach is limited. It is not possible to forecast changes to shoreline modifications at this time.

5. Development by Shoreline Environment Designation

There are 21 vacant parcels totaling 1,112 acres intersecting the shoreline jurisdiction, as shown in Table 3-28. Development potential exists primarily in the Shoreline Residential shoreline environment designation despite the relatively small amount of vacant land in this designation. Commercial forestry activities may occur in the Urban Conservancy designation, although any such activities would likely occur outside of the shoreline jurisdiction.

Table 3-28. Development Potential by Shoreline Environment Designation in the Little Hoquiam River Reach.

Shoreline Environment Designation	Number of Vacant Parcels	Area in Acres
Urban Conservancy	13	1,108
Shoreline Residential	8	4
Total	21	1,112

4 STATE, LOCAL, AND FEDERAL REGULATIONS

4.01 LOCAL PLANS AND REGULATIONS

Local plans and regulations other than the SMP that influence development activity in the shoreline are listed below.

4.01.01 COMPREHENSIVE PLAN

Aberdeen updated and amended its 1971 Comprehensive Plan in 2001. The 2001 Comprehensive Plan included several policies supporting the integration of the SMP and the Grays Harbor Estuary Management Plan (GHEMP) with the city's other policies and regulations as well as policies related to shoreline development. Some examples of these policies included establishing a Waterfront Development area to encourage the redevelopment of underutilized and vacant waterfront areas suitable for a mix of uses. The 2001 Comprehensive Plan recognized unique opportunities provided by access to shorelines of statewide significance and included special provisions to encourage compatibility among these various uses. The Aberdeen 2001 Comprehensive Plan also addressed the development of aquaculture resources.

Cosmopolis adopted a Comprehensive Development Plan in the early 2000s. Similar to the Aberdeen Comprehensive Plan, it included several policies supporting the integration of the SMP and the GHEMP with the city's other policies and regulations as well as policies related to shoreline development, such as provisions for waterfront development and aquaculture. The Comprehensive Development Plan also noted that waterfront development within the city should be consistent with the Port of Grays Harbor's most current Industrial Properties Master Plan, WSDOT's most current Washington Coastal Corridor Master Plan, and the most current Revitalization Potentials on the Grays Harbor Waterfront report.

Hoquiam adopted a Comprehensive Plan in 2009. The city also adopted the Downtown Hoquiam Historic Preservation Plan in 2010 that addresses the preservation of structures within the shoreline jurisdiction along the Hoquiam River. As part of this SMP update, policies related to integration of the SMP with the city's Comprehensive Plan will likely be added to the Comprehensive Plan.

4.01.02 MUNICIPAL REGULATIONS

The city of Aberdeen provides development guidelines and public works standards that would be applicable to development in the shoreline jurisdiction, such as standards related to storm drainage and surface water in AMC Title 13. The city's storm and surface water management regulations are found in AMC 13.70 (Ordinance 6503, 2010). The next update to AMC 13.70 will be to respond to the 2013-18 Phase II Western Washington Municipal Stormwater Permit due June 30, 2018. In 1988, the city incorporated the GHEMP into its SMP.

The city of Cosmopolis provides development guidelines and public works standards that would be applicable to development in the shoreline jurisdiction, such as standards related to storm drainage and surface water in CMC Title 12. The city's storm drainage regulations are found in CMC 12.12 (Ordinance 1090, added 2000). It is not clear how the city regulates fill and grade activities, outside of SEPA review. The GHEMP was adopted under CMC 15.12 (Ordinance 882, added 1988); and if its regulations conflict with the adopted SMP, the more restrictive regulations will be followed.

The city of Hoquiam's storm and surface water management regulations are found in HMC 8.14 (Ordinance 05-24§1, 2005). The city regulates fill and grade activities via SEPA review.

4.01.03 CRITICAL AREAS REGULATIONS

The city of Aberdeen's critical areas regulations are found in AMC 14.100 and were last updated in 2009 (Ordinance 6474). AMC 14.100 addresses critical aquifer recharge areas, wetlands, frequently flooded areas, geologically hazardous areas, and fish and wildlife habitat conservations areas. The city updated its critical areas regulations in 2009. In general, protection of critical areas is provided through survey, analysis, and reporting requirements; regulating certain activities; requiring buffers, setbacks, and critical area tracks; and by requiring mitigation for unavoidable impacts.

In AMC 14.100.550, Type S Water, which are all waters that are defined as "shorelines of the state" under the jurisdiction of the SMA, are assigned buffers of 150 feet. The stream buffers for other types of streams range from 50 to 150 feet. In AMC 14.100.554, other types of fish and habitat conservation area buffers are based on type of area and, depending upon the type of area, recommendations by Washington State Department of Fish and Wildlife (WDFW) PHS Program, site managers, or on a case-by-case basis with the city coordinating with the WDFW and other state, federal, or tribal experts.

According to the Department of Commerce, as of April 4, 2014, the city of Cosmopolis had not completed the required update of its CAO; and, from our records, the city does not have a CAO that designates or regulates critical areas.

The city of Hoquiam's critical areas regulations are found in HMC 11.06 (Ordinance 08.21§1, 2008). HMC 11.06 addresses wetlands, geologically hazardous areas, fish and wildlife habitat conservation areas, and frequently flooded areas. In HMC 11.06.260, Type S Waters are assigned buffers of 150 feet. The stream buffers for other types of streams range from 50 to 150 feet.

4.02 STATE REGULATIONS

Aside from the SMA, Washington state regulations most relevant to development in shorelines include the Aquatic Lands Act, Forest Practices Act (FPA), Hydraulic Code, SEPA, and Watershed Planning Act. Those regulations are summarized below.

A number of state agencies, such as Ecology, the WDFW, and the Washington State Department of Natural Resources (WDNR) are involved in implementing these regulations. Ecology can review all shoreline projects that require a shoreline permit, but has specific regulatory authority over shoreline conditional use permits and shoreline variances. Other agency reviews of shoreline developments are typically triggered by in-water or over-water work, discharges of fill or pollutants into the water, or substantial land clearing.

Depending on the nature of the proposed development, state regulations can play an important role in the design and implementation of a shoreline project, ensuring that impacts on shoreline functions and values are avoided, minimized, and/or mitigated.

4.02.01 AQUATIC LANDS ACT

In 1984, the Washington State Legislature passed what is commonly referred to as the Aquatic Lands Act (Chapter 79.105 through 79.135 RCW) and delegated to WDNR the responsibility to manage state-owned aquatic lands including harbor areas. The aquatic lands statutes (RCW 79.100 through 79.145) direct WDNR to manage aquatic lands to achieve a balance of public benefits, including public access, navigation and commerce, environmental protection, renewable resource use, and revenue generation when consistent with the other mandates. In addition, it also identifies water-dependent uses as priority uses for the transport of useful commerce.

If a proposed project requires the use of state-owned aquatic lands, the project may be required to obtain an Aquatic Use Authorization from WDNR and enter into a lease agreement. WDNR recommends that all proponents of a project waterward of the OHWM contact WDNR to determine whether the project will be located on state-owned aquatic lands, and, if so, to

determine whether the land is available, whether the proposed use is appropriate, and how the project can be constructed to avoid or minimize impacts to aquatic resources.

Aberdeen, Cosmopolis, and Hoquiam each have designated Harbor Areas, which are public lands that are defined in RCW 79.105.060 as "...area[s] of navigable waters determined as provided in Article XV, section 1 of the state Constitution, which shall be forever reserved for landings, wharves, streets, and other conveniences of navigation and commerce." Chapter 79.115 RCW describes the process for establishing harbor line and areas, the process to follow if they are relocated, as well as harbor area leases. The harbor area is to be "...forever reserved for landings, wharves, streets, and other conveniences of navigation and commerce" according to RCW 79.115.010.

4.02.02 FOREST PRACTICES ACT

The FPA (Chapter 76.09 RCW) regulates activities related to growing, harvesting, or processing timber. The FPA is implemented by the Forest Practices Rules, which are administered by the WDNR. The Forest Practices Rules establish standards for forest practices such as timber harvest, pre-commercial thinning, road construction, fertilization, and forest chemical application. The rules are designed to protect public resources such as water quality and fish habitat while maintaining a viable timber industry.

Forest practices are not regulated under the SMA unless the land is being converted to a use besides growing trees, or the commercial harvest is within 200 feet of a shoreline of statewide significance and exceeds the harvest limits established in the SMA. Conversions must comply with the provisions in the SMP for the new use.

4.02.03 HYDRAULIC CODE

Chapter 77.55 RCW, the Hydraulic Code, gives the WDFW the authority to review, condition, and approve or deny any construction activity that will use, divert, obstruct, or change the bed or flow of state waters. These activities include projects such as the installation or modification of piers, shoreline stabilization measures, culverts, and bridges. These types of projects must obtain a hydraulic project approval from WDFW, which will contain conditions intended to prevent damage to fish and other aquatic life, and their habitats. In some cases, the project may be denied if significant impacts would occur that could not be adequately mitigated.

4.02.04 STATE ENVIRONMENTAL POLICY ACT

SEPA provides a way to identify possible environmental impacts that may result from governmental decisions. These decisions may be related to issuing permits for private projects, constructing public facilities, or adopting regulations, policies or plans. Information provided

during the SEPA review process helps agency decision-makers, applicants, and the public understand how a proposal will affect the environment. This information can be used to change a proposal to reduce likely impacts, or to condition or deny a proposal when adverse environmental impacts are identified.

4.02.05 WATERSHED PLANNING ACT

The Watershed Planning Act of 1998 (Chapter 90.82 RCW) was passed to encourage local planning of local water resources, recognizing that there are citizens and entities in each watershed that have the greatest knowledge of both the resources and the aspirations of those who live and work in the watershed; and who have the greatest stake in the proper, long-term management of the resources.

4.03 FEDERAL REGULATIONS

Federal regulations most pertinent to development in the shorelines within the cities include the Clean Water Act, the ESA, the Rivers and Harbors Act, and the Comprehensive Environmental Response, Compensation, and Liability Act (CERCLA). Those regulations are summarized below. Other relevant federal regulations include the National Environmental Policy Act, Anadromous Fish Conservation Act, Clean Air Act, and Migratory Bird Treaty Act.

A variety of agencies, such as the US Army Corps of Engineers (USACE), National Marine Fisheries Service (NMFS), and US Fish and Wildlife Service (USFWS), are involved in implementing these regulations, with review of shoreline development typically triggered by inwater or over-water work, or discharges of fill or pollutants into the water. Depending on the nature of the proposed development, federal regulations can play an important role in the design and implementation of a shoreline project, ensuring that impacts to shoreline functions and values are avoided, minimized, and/or mitigated.

4.03.01 CLEAN WATER ACT

Two sections of the federal Clean Water Act are particularly relevant to regulating activity in shoreline areas: Section 402 and Section 404.

Section 402 required the United States Environmental Protection Agency (EPA) to develop and implement the National Pollutant Discharge Elimination System (NPDES) program. The NPDES program controls water pollution by regulating point sources that discharge pollutants into waters of the United States. Point sources are discrete conveyances such as pipes or manmade ditches. Municipal, industrial, and other facilities must obtain permits if their discharges

go directly to surface waters. In Washington state, Ecology has been delegated the responsibility by EPA for managing implementation of this program.

Section 404 of the Clean Water Act provides the USACE, under oversight by the EPA, with the authority to regulate the discharge of dredged or fill material into waters of the United States, including wetlands. Under Section 404, the extent of USACE jurisdiction extends to mean high water line. USACE must review and approve many activities in the shoreline, including, but not limited to, depositing fill, dredged, or excavated material in waters and/or adjacent wetlands; shoreline and wetland restoration projects; and culvert installation or replacement.

4.03.02 ENDANGERED SPECIES ACT

Section 9 of the ESA prohibits take of listed species. Take has been defined in Section 3 of the ESA as to harass, harm, pursue, hunt, shoot, wound, kill, trap, capture, or collect, or to attempt to engage in any such conduct. The take prohibitions of the ESA apply to everyone, so any action of the cities that results in a take of listed fish or wildlife would be a violation of the ESA and expose the cities to risk of lawsuit. Per Section 7 of the ESA, USACE must consult with the NMFS and the USFWS on any projects that fall within USACE jurisdiction (e.g., Clean Water Act Section 404 or Rivers and Harbors Act Section 10 permits) that could affect species listed under the Endangered Species Act. These agencies ensure that the project includes impact minimization and compensation measures for protection of listed species and their habitats.

4.03.03 RIVERS AND HARBORS ACT

Section 10 of the Rivers and Harbors Act of 1899 provides USACE with the authority to regulate activities that may affect navigable waters of the United States. These waters are subject to the ebb and flow of the tide and/or are currently used, or have been used in the past, or may be susceptible for use to transport interstate or foreign commerce. The Chehalis River is included in the list of federally designated navigable waters up to river mile 68.0. Under Section 10, the extent of USACE jurisdiction in navigable waterways extends to the mean high water line. Proposals to construct new or modify existing in-water structures (including, but not limited to, piers, marinas, bulkheads, and breakwaters), to excavate or dredge, or to alter or modify the course, location, condition, or capacity of navigable waters must be reviewed and approved by USACE.

4.03.04 COASTAL ZONE MANAGEMENT ACT

The Coastal Zone Management Act (CZMA) of 1972 provides management of the nation's coastal resources. The CZMA is administered by NOAA, and the goal of the Act is to "preserve, protect, develop, and where possible, to restore or enhance the resources of the nation's coastal zone." The CZMA has three programs including the Coastal Zone Management

Program. Through this program, the federal government and coastal states enter into voluntary partnerships to address coastal issues and create state and territorial coastal management programs.

4.03.05 COMPREHENSIVE ENVIRONMENTAL RESPONSE, COMPENSATION, AND LIABILITY ACT

CERCLA, commonly known as Superfund, established requirements for closed and abandoned hazardous waste sites, established liability for releases of hazardous waste at such sites, and established a fund to provide for cleanup when no responsible party could be identified. The law authorizes two kinds of response actions:

- Short-term removals, for which actions may be taken to address releases or threatened releases requiring prompt response
- Long-term remedial response actions, which permanently and significantly reduce the
 dangers associated with releases or threats of releases of hazardous substances that are
 serious but not immediately life threatening. Such actions can be conducted only at
 sites listed on EPA's National Priorities List.



5 NET EFFECT ON ECOLOGICAL FUNCTIONS

As described in the previous chapters, the proposed SMP provides a substantially increased level of protection to shoreline ecological functions. Implementation of the proposed SMP is expected to protect shorelines within the cities, resulting in no net loss of shoreline ecological function. In addition, the application of the SMP may improve ecological functions over time through restoration efforts and significant enhancement incentives in targeted areas, such as in the Urban Conservancy environment designation.

State and federal regulations, acting in concert with this SMP, will provide further assurances of improved shoreline ecological functions over time. Together with the implementation of the Shoreline Restoration Plan, the SMP is expected to begin to address the enhancement and restoration of shoreline functions in those areas where they are currently impaired.

5.01 EFFECTS OF SMP PROVISIONS

Despite a relatively limited potential or likelihood for significant development to occur over the 20-year planning period, it is an overall goal of the SMP and SMP update process to ensure no net loss of shoreline ecological function, as well as the long-term enhancement, of unique shoreline features, natural resources, and fish and wildlife habitat. The SIC identified four ecologic function categories including hydrologic, vegetation, hyporheic, and habitat.

Table 7-5 and Table 7-6 provide a summary of potential cumulative impacts to shoreline ecological function categories that are associated with reasonably foreseeable future development, and the elements that are included in the SMP which act as countermeasures toward ensuring no net loss of ecological function. Table 7-7 provides a summary of the SMP provisions, goals, policies, and regulations that support no net loss of ecological functions in the cities' shoreline jurisdiction. It also summarizes the effects of cumulative impacts on shoreline functions.

5.02 NET EFFECT

As describe above, the proposed SMP provides a substantial level of protection for shoreline ecological functions through strategies such as shoreline buffers, shoreline structural setbacks, and mitigation requirements where impacts are not otherwise avoided, resulting in no net loss of ecological function. Additional protection and potential for enhancement of ecological

functions is provided through consistency with other federal, state, and local laws and policies. Together, with implementation of the Shoreline Restoration Plan, the proposed SMP has high potential for improving ecological functions in areas of the shoreline jurisdiction where they are currently impaired. Therefore, the cumulative impacts of development in the shoreline jurisdiction are expected to result in no net loss of shoreline ecological functions.

5.03 UNANTICIPATED CUMULATIVE IMPACTS

In accordance with (WAC 173-26-201(3)(d)(iii)), the SMP has been developed to avoid or mitigate unanticipated or uncommon impacts that cannot be reasonably identified at this time. Impact avoidance and mitigation will occur during the cities' permit review process for future development in the shoreline jurisdiction. Conditional use permits will be required for development proposals or shoreline uses that are not classified or set forth in the SMP.

Mitigation sequencing will be applied to all development during permit review under SMP Section 4.04: Environmental Impacts to avoid new incremental impacts to shoreline ecological functions. To ensure mitigation sequencing is applied, the cities' critical areas regulations, which regulates wetlands, streams, fish and wildlife habitat areas, and other critical areas, was modified to reflect the requirements of the SMA and included as SMP Appendix 2.

Additionally, minimum criteria for review and approval of conditional use permits have been incorporated into the SMP administration provisions pursuant to WAC 173-27-210 and WAC 173-27-160. The criteria include the provision that

"the proposed use will cause no unreasonably adverse effects to the cities shoreline jurisdiction, will not result in a net loss of ecological functions, and will not be incompatible with the environment designation or zoning classification in which it is to be located."

Additionally, it includes the criteria that

"...consideration of cumulative impacts resultant from the proposed use has occurred and has demonstrated that no substantial cumulative impacts are anticipated, consistent with WAC 173-27-160(2)."

5.04 CONCLUSION

The reasonably foreseeable future development and associated impacts on shoreline ecological functions, in conjunction with the cities' SMP provisions, goals, policies, and regulations;

Shoreline Restoration Plan; and other existing laws, policies, and regulations beyond the SMP were reviewed and compared for this CIA. Together, they provide the basis for evaluating the net effect of both anticipated and unanticipated cumulative impacts of development on shoreline functions. Based on this CIA, the proposed SMP includes policies and regulations that will achieve no net loss of ecological functions as the SMP is implemented over time.



6 CONCLUSIONS REGARDING NO NET LOSS

The SMP update process has provided the opportunity to identify baseline environmental conditions, anticipate future impacts to shoreline resources, and provide restoration opportunities within the cities' shoreline jurisdiction. Changes to the SMP were informed by the best technical information gathered during the update process. The proposed SMP provides a new system of shoreline environment designations that establishes more uniform management of the cities' shorelines.

The system of shoreline environment designations and use regulations in the proposed SMP is consistent with current conditions established in the SIC, the existing land use pattern, as well as the land use vision planned for in the cities' comprehensive plan, zoning, and other long-range planning documents. Based on this consistency, it is unlikely that substantial changes in the type of shoreline land uses will occur in the future. Furthermore, the use of aquatic designations will provide a means for protecting and managing the resources that are unique to the aquatic environments.

The updated development standards and regulation of shoreline modifications provides more protection for shoreline processes. The updated standards and regulations are more restrictive of activities that would result in adverse impacts to the shoreline environment. In addition, the *Restoration Plan* developed as part of the SMP Update provides the cities with opportunities to improve or restore ecological functions that have been impaired because of past development activities. Furthermore, the proposed SMP is meant to compliment city, state, and federal efforts to protect shoreline functions and values.

The cities are required to monitor development under the proposed SMP to ensure no net loss. The *Restoration Plan* recommends that city staffs track all land use and development activity, including exemptions, within shoreline jurisdiction, and incorporate actions and programs of individual departments as well. It is suggested that city staffs assemble a report to coincide with the eight-year periodic review of the SMP required by RCW 90.58.080. Following the goals and objectives of the proposed SMP, the report could be used to determine whether implementation of the SMP is meeting the basic goal of no net loss of ecological functions relative to the baseline condition established in the SIC.

Based on assessment of these factors, the cumulative actions taken over time in accordance with the provisions outlined in the proposed SMP are not likely to result in a net loss of overall ecological functions from the existing baseline conditions within the cities' shoreline jurisdiction. An overall improvement in ecologic functions is expected in the cities' shoreline

due to restoration efforts proposed along the shoreline with redevelopment and shoreline enhancement.



7 CUMULATIVE IMPACT ANALYSIS TABLES





Table 7-1. Cumulative Impacts to the Shoreline Environment – Nutrient/Pollutant Delivery and Removal

Function: Water Quality

Shoreline Alterations Impacting	Proposed Restoration/	Non-Regulatory
Processes and Functions	Protection Measures and Draft SMP Policies and Regulations	Measures
<u>Current Condition:</u>	<u>Proposed Overall Measures:</u>	Restore degraded
Existing impervious surfaces	Protect existing waterway resources and associated wetlands,	wetlands.
increase delivery of nutrients to	including buffers (SMP Section 4.03: Critical Areas, SMP Section	
waterways.	4.04: Environmental Impacts, SMP Section 5.04.02: Shoreline	Restore degraded
	Buffers, and SMP Appendix 2: Critical Areas Regulations), and	riparian areas through
Ditching, draining, and filling of	restore riparian areas (SMP Section 4.08: Vegetation Conservation).	replanting with native
wetlands and clearing of riparian		species.
has occurred previously within the	SMP Section 4.03: Critical Areas, SMP Section 4.04: Environmental	
cities.	Impacts, and SMP Appendix 2: Critical Areas Regulations regulate	The Shoreline
	critical areas such as critical aquifer recharge areas within the	Restoration Plan
<u>Degree of future cumulative impact</u> :	shoreline jurisdiction.	outlines the non-
New development may result in		regulatory measures
additional impervious surfaces and	SMP Chapter 3: Shoreline Environment Designations and SMP	that will be available to
may result in further impacts to	Section 5.03: Allowed Shoreline Uses regulate the type of	the cities to help
existing aquatic resources at risk	development that is permitted by shoreline environment	address these issues.
including associated wetlands.	designation.	
Potential development of residential	All shoreline uses and activities shall utilize best management	
lots adjacent to the shoreline is	practices (BMPs) to minimize any increase in surface runoff and to	
small, so future impacts should be	control, treat and release surface water runoff so that receiving	
low.	water quality is not adversely affected during both construction	
	and operation (SMP Section 4.09).	
Nutrient/pollutant processes and		
water quality functions within the	The SMP specifically addresses water quality in SMP Section 4.09:	
cities' shoreline may be impacted by	Water Quality.	

Shoreline Alterations Impacting Processes and Functions	Proposed Restoration/ Protection Measures and Draft SMP Policies and Regulations	Non-Regulatory Measures
existing roadways, septic systems,		
and potential expansions.	The cities' Comprehensive Plans addresses cooperation with the	
	Grays Harbor County Health District to ensure pollutants from	
	septic systems do not enter groundwater.	



Table 7-2. Cumulative Impacts to the Shoreline Environment – Surface and Groundwater Flow

Function: Reducing downstream flooding and erosion (surface storage), aquifer recharge and storage

Shoreline Alterations Impacting Processes and Functions	Proposed Restoration/ Protection Measures and Draft SMP Policies and Regulations	Non-Regulatory Measures
Current Condition:	Proposed Overall Measures:	Restore degraded
Impervious areas and clearing decrease	Minimize impacts to surface and groundwater	wetlands.
infiltration recharge, subsurface storage, and	processes by employing nonstructural approach to	
groundwater discharge to rivers and wetlands.	reducing downstream flooding and erosion. This	Restore degraded
	would include protecting and restoring wetlands.	floodplain and riparian
Wetland fill, development in floodplain	Reference found in SMP Section 4.05: Flood Hazard	areas through replanting
(including shoreline protective structures)	Management, SMP Section 4.04: Environmental	with native species.
reduces surface storage, overbank flooding and	Impacts, SMP Section 5.04.02: Shoreline Buffers, and	
increased flooding frequency and duration.	SMP Chapter 6: Shoreline Modification Policies &	The Shoreline Restoration
	Regulations.	<i>Plan</i> outlines the non-
Degree of future cumulative impact:		regulatory measures that
New development will remove vegetated areas	SMP Section 4.03: Critical Areas, SMP Section 4.05:	will be available to the
and increase impervious cover. Additional	Flood Hazard Management, and SMP Appendix 2:	cities to help address
impacts to surface storage functions may occur	Critical Areas Regulations regulate frequently	these issues.
from shoreline fill and encroachment.	flooded areas and riparian corridors.	
Potential development of residential lots	SMP Chapter 3: Shoreline Environment Designations	
adjacent to the shoreline is small, so future	and SMP Section 5.03: Allowed Shoreline Uses	
impacts should be low.	regulated the type of development that is permitted	
	by shoreline environment designation.	
Residential development is allowed in the High		
Intensity, Shoreline Residential, and Urban	The SMP specifically addresses flood hazard	
Conservancy shoreline designation areas	reduction in SMP Section 4.05: Flood Hazard	
adjacent to the waterways.	Management.	

Table 7-3. Cumulative Impacts to the Shoreline Environment – Sediment Transport

Function: Sediment delivery and removal from area water systems

Shoreline Alterations Impacting Processes and Functions	Proposed Restoration/ Protection Measures and Draft SMP Policies and Regulations	Non-Regulatory Measures
<u>Current Condition:</u>	Proposed Overall Measures:	Create incentive
Sediment delivery and removal processes	Minimize the delivery of sediment from land alterations	programs to conserve
have been affected by both natural and	through retention of natural vegetation, protection of	and retain native
man-made factors.	riparian corridors, application of a comprehensive erosion	vegetation and restore
	and sedimentation control program and measures and	native vegetation where
Development in the watershed has altered	proper siting of development. References found in SMP	none is present.
the process of sediment transport.	Section 4.08 Vegetation Conservation, SMP Section	
Converting vegetation to roads and	5.04.02: Shoreline Buffers, and SMP Section 6.03:	Programs such as on-
development has altered or accelerated	Clearing, Grading, and Fill	site density transfers
sediment transport processes within the		and conservation
basin.	SMP Section 4.03: Critical Areas and SMP Appendix 2:	easements could help
	Critical Areas Regulations regulates geologically hazardous	protect these areas.
Future Cumulative Impact:	areas and riparian corridors in the shoreline jurisdiction.	
Potential for further sediment delivery into		The Shoreline
water systems without protective vegetation	The SMP specifically addresses water quality in SMP	Restoration Plan
due to land clearing and development	Section 4.09: Water Quality.	outlines the non-
upstream of the cities.		regulatory measures
	In SMP Section 6.03: Clearing, Grading, and Fill, land	that will be available to
Development may affect storage of surface	clearing, grading, and filling must be limited to the	the cities to help
waters in wetlands and floodplains in this	minimum necessary for development.	address these issues.
basin, which in turn could affect flooding,		
and erosion functions within downstream	SMP Section 6.08: Shoreline Stabilization prefers	
shoreline areas along waterways.	nonstructural to structural measures to stabilize banks	

Table 7-4. Cumulative Impacts to the Shoreline Environment – Habitat Biodiversity

Function: Fish and wildlife habitat, food production and delivery

Shoreline Alterations Impacting Processes and Functions	Proposed Restoration/ Protection Measures and Draft SMP Policies and Regulations	Non-Regulatory Measures
Current Condition:	Proposed Overall Measures:	Restore degraded
Important in-stream, riparian, and marine	Protect and restore riparian habitat, aquatic habitat, and	wetlands and the aquatic
habitat is present in waterways.	wetlands (SMP Section 4.03: Critical Areas and SMP Appendix 2: Critical Areas Regulations).	system.
Habitat elements important to fish include		This includes restoring
riparian cover, passage for migration, clean	The SMP specifically addresses water quality in SMP	degraded riparian and
water, and spawning habitat and forage	Section 4.09: Water Quality.	aquatic habitat by
habitat, and the availability of food sources.		planting with native
	The SMP specifically addresses protection and	species where possible
Habitat functions are altered with	restoration of native vegetation within the shoreline	and the addition of
development, shoreline armoring, road	jurisdiction. In SMP Section 4.08: Vegetation	habitat features.
construction, culvert installation, loss of	Conservation, SMP Section 5.04.02: Shoreline Buffers,	
riparian cover, and stream and riverbank	and SMP Section 6.04: Clearing, Grading, and Fill, the	The Shoreline Restoration
modification.	purpose is to conserve vegetation in the shoreline	Plan will outline the non-
	jurisdiction, restrict clearing and grading to the minimum	regulatory measures that
Alteration of scrubland habitat, loss of	amount necessary, and control invasive weeds and non-	will be available to the
wetlands, streams, and rivers reduce the	native species.	cities to help address
overall habitat for wildlife species, including		these issues.
mammals, amphibians, reptiles, waterfowl,	SMP Section 4.08: Vegetation Conservation calls for the	
birds and other wildlife species.	cities to protect and restore diversity of vegetation and	
	habitat associated with shoreline areas.	
Habitat connectivity is diminished as		
riparian cover is removed and culverts,	SMP Section 4.03: Critical Areas and SMP Appendix 2:	
bridges, bulkheads, riprap, filling, and	Critical Areas Regulations regulate critical fish and wildlife	

Shoreline Alterations Impacting Processes and Functions	Proposed Restoration/ Protection Measures and Draft SMP Policies and Regulations	Non-Regulatory Measures
dredging interrupt aquatic systems.	conservation areas within the shoreline jurisdiction. These sections require all shoreline development to be	
Loss of habitat features such as banks with scrubland vegetation decreases wildlife cover, denning, perching, and nesting habitat.	located, designed, constructed, and managed to avoid disturbance of and minimize adverse impacts to wildlife resources, including spawning, nesting, rearing and habitat areas and migratory routes.	
Future cumulative impacts: Future impacts should be low if provisions of the SMP are followed.		
Any future development may affect habitat and water quality functions within the cities' shoreline.		

Table 7-5. Shoreline Function Impacts Associated with Development or Agriculture and SMP Counter Measures

Function Category	Potential Cumulative Impacts to Shoreline Functions	SMP Countermeasures
Hydrologic	Altered flows and water quality associated with increased impervious surface.	 In SMP Chapter 3: Shoreline Environment Designations, environment designations concentrate development in least sensitive areas. SMP Section 5-12: Parking limits type and location of parking facilities. SMP Section 4.09: Water Quality requires development to follow the applicable local jurisdiction stormwater management programs and regulations.
Vegetation	 Reduced water quality from increase in pesticide and fertilizer. Increased risk of bank instability, increased erosion, and increased turbidity associated with vegetation clearing. 	 SMP Section 5.04.02: Shoreline Buffers requires increased buffers if necessary to protect functions and provides for minimum building setbacks SMP Section 4.09: Water Quality requires BMPs and compliance with the city's stormwater management program for clearing and grading. SMP Section 4.04: Environmental Impacts establish mitigation standards for vegetation clearing. SMP Section 4.08: Vegetation Conservation regulates clearing of vegetation clearing.

Function Category	Potential Cumulative Impacts to Shoreline Functions	SMP Countermeasures
Hyporheic	 Increased need for bank stabilization or protection structures could result in direct disturbance and alteration of the hyporheic zone, reducing the potential for water or sediments storage, and removal of nutrients or toxins, altered water temperatures, or other water quality conditions. Altered surface water and groundwater exchange due to agricultural practices. 	 SMP Section 5.04.02: Shoreline Buffers requires shoreline buffers and structural setbacks. SMP Section 6.08: Shoreline Stabilization limits shoreline stabilization and encourages non-structural treatments.
Habitat	 Reduced habitat area or suitability for specific species. Reduced habitat complexity and habitat connectivity. 	 SMP Section 5.03: Allowed Uses limits non-water oriented uses. SMP Section 4.07: Restoration provides standards for restoration activities and consistency with the Shoreline Restoration Plan.

Table 7-6. Shoreline Function Impacts Associated with In-water and Overwater Structures or Shoreline Modifications and SMP Counter Measures

Function Category	Potential Cumulative Impacts to Shoreline Functions	SMP Countermeasures
Hydrologic	 Altered hydraulics that affects habitat conditions or reduce potential for habitat formation. Altered movement of sediments. 	 SMP Chapter 6: Shoreline Modification Policies & Regulations establish limitations and standards for shoreline modifications including dredging, fill, and shoreline stabilization.
Vegetation	Reduced riparian vegetation resulting in increased erosion, bank instability, and altered habitat.	 SMP Section 4.08: Vegetation Conservation includes provisions for vegetation conservation. SMP Section 4.09: Water Quality requires BMPs and compliance with city's stormwater management program for clearing and grading.
Hyporheic	Water quality impacts resulting from structures interfering with hyporheic flows.	SMP Section 6.08: Shoreline Stabilization limits shoreline stabilization and encourages non-structural treatments.
Habitat	 Altered substrate composition due to hydrologic and wave energy impacts. Reduced habitat complexity and connectivity between terrestrial and aquatic environments. Increased shading or substrate alteration affecting plant growth, benthic community, and behavior of aquatic organisms. Altered ecological interactions. 	 SMP Section 5.07: Boating Facilities and SMP Section 6.07: Overwater Structures and Launching Facilities provide provisions for boating facility design, including location, size, number, and operation standards. SMP Section 5.06: Aquaculture prohibits aquaculture facilities. SMP Section 4.03: Critical Areas, SMP Section 4.04: Environmental Impacts, and SMP Section 4.08: Vegetation Conservation include provisions for habitat enhancement, vegetation conservation, and mitigation standards.

Table 7-7. Summary of Shoreline Master Program and Effects of Cumulative Impacts on Shoreline Functions

SMP Chapter containing goals, policies, or regulations, to protect ecological functions	Purpose of SMP Provision, Goals, Policy or Regulation	Summary of Cumulative Impacts Effects on Key Shoreline Functions ¹
SMP Chapter 2: Shoreline Management Goals	 Establishes a framework upon which the more detailed SMP shoreline use environments, policies, regulations, and administrative procedures are based. Specifically, includes a conservation element to preserve natural resources and provide for no net loss of ecological function. 	 Serves to protect all functions potentially affected by the SMP, future development, and shoreline restoration or enhancement activities.
SMP Chapter 3: Shoreline Environment Designations	 Defines and maps the shoreline jurisdiction and environment designations of all the shorelines in the cities. Policies and regulations specific to the four designated shoreline environments (Aquatic, High Intensity, Shoreline Residential, and Urban Conservancy) are detailed in this chapter. The shoreline environment designations are the key to providing specific management policies and regulations to ensure no net loss in both developed and undeveloped areas with high functions. 	Protects all functions, with focus on preserving and enhancing existing shoreline ecological functions.
SMP Chapter 4: General Policies & Regulations	 Sets forth the general policies and regulations that apply to uses, developments, and activities in all shoreline areas of the cities. Specifically, it contains the requirement that all development and uses meet no net loss, and include measures to mitigate environmental impacts. Provides specific standards for critical areas, environmental impacts, flood hazard reduction, restoration, shoreline modifications, vegetation conservation, and water quality to achieve no net loss. 	 Protects all functions with focus on critical areas, riparian vegetation, and water quality and quantity. Provides standards for environmental impacts review and mitigation

SMP Chapter containing goals, policies, or regulations, to protect ecological functions	Purpose of SMP Provision, Goals, Policy or Regulation	Summary of Cumulative Impacts Effects on Key Shoreline Functions ¹
	 Requires periodic review of shoreline conditions to determine whether other actions are necessary to ensure no net loss with the provisions in SMP Chapter 7: Administration. 	
SMP Chapter 5: Specific Shoreline Use Policies & Regulations	 Sets forth policies and regulations governing specific categories of uses and activities typically found in shoreline areas. For example, establishes minimum shoreline setbacks, prohibits industry and mining, and limits in-stream structures to fish habitat enhancements. 	 Protects all functions, with specific focus on the unique aspects of uses that require specific and unique requirements to assure no net loss.
SMP Chapter 6: Shoreline Modification Policies & Regulations	 Sets forth policies and regulations that apply to shoreline modifications. Specifically regulates in-water structures and clearing and grading. 	Protects all functions with focus on in-water uses and modifications.
SMP Appendix 2: Critical Areas Regulations	 Sets forth policies and regulations that apply to critical areas within the shoreline jurisdiction. Critical areas regulations will apply to the shoreline jurisdiction associated with the cities' rivers and lakes. 	Protects critical areas within the shoreline jurisdiction to assure no net loss.

¹ Key functions for the shoreline jurisdiction and specific reaches are described in the SIC.

8 REFERENCES

AHBL. 2015. Shoreline Master Program, update.

Ecology. 2010. SMP Handbook. Washington State Department of Ecology.

Herrera and AHBL. 2014. *Shoreline Inventory and Characterization Report*. Prepared for the Cities of Aberdeen, Cosmopolis, and Hoquiam by Herrera Environmental Consultants, Inc. and AHBL. October 23, 2014.

NMFS. 2010. Endangered Species Act – Section 7 Consultation Biological Opinion and Magnuson-Stevens Fishery Conservation and Management Act Essential Fish Habitat Consultation: SR 520 Pontoon Construction Project, Grays Harbor, HUC 17100105, Grays Harbor County, Washington. National Marine Fisheries Service. October 25, 2010.

NMFS. 2013. Pacific Eulachon/Smelt (Thaleichthys pacificus) fact sheet. National Marine Fisheries Service. http://www.nmfs.noaa.gov/pr/species/fish/pacificeulachon.htm. Accessed April 15, 2013.

PFMC. 1999. Amendment 14 to the Pacific Coast Salmon Plan. Appendix A: Description and Identification of Essential Fish Habitat, Adverse Impacts and Recommended Conservation Measures for Salmon. Pacific Fishery Management Council, Portland, Oregon.

Wood, N. and C. Soulard. 2008. Variations in community exposure and sensitivity to tsunami hazards on the open-ocean and Strait of Juan de Fuca coasts of Washington, USGS Scientific Investigations Report 20008-5004.

WDFW. 2008. Washington State Priority Habitats and Species List. Washington State Department of Fish and Wildlife. August 2008.

WDFW. 2013b. Threatened and Endangered Wildlife in Washington: 2012 Annual Report. Listing and Recovery Section, Wildlife Program, Washington State Department of Fish and Wildlife, Olympia, Washington.

WDFW. 2014b. Forage fish Spawning Location Map. Washington State Department of Fish and Wildlife. http://wdfw.wa.gov/conservation/research/projects/marine_beach_spawning/ (accessed July 7, 2014).