North Shore Levee Update





Cities of Aberdeen and Hoquiam

Chehalis Basin Strategy

Partners:


- Chehalis Basin Strategy
- WA Dept. of Commerce
- Grays Harbor County



Thursday, November 5, 2020

Recap: Flood Risk

(December 10, 2015 <u>high tide</u>)



F Street in Aberdeen

Riverside Avenue in Hoquiam

Recap: Flood Risk

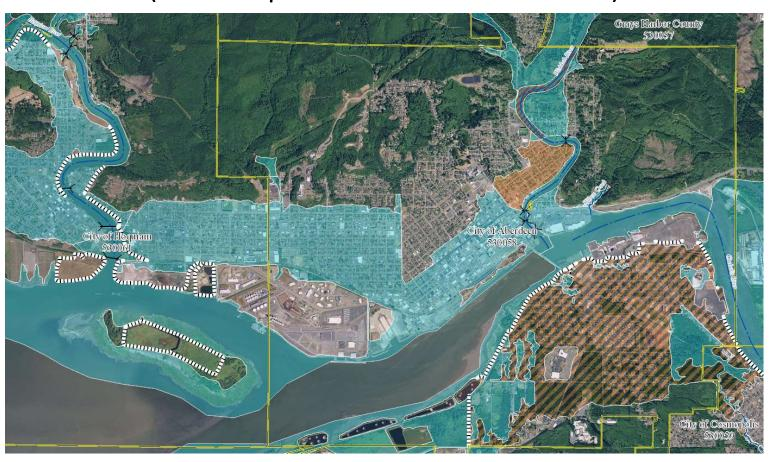
(January 4-5, 2015 <u>rainfall event</u>)



Conger Street in Aberdeen

Oak Street in Aberdeen

Recap: NFIP Regulations (Blue = Special Flood Hazard Area)

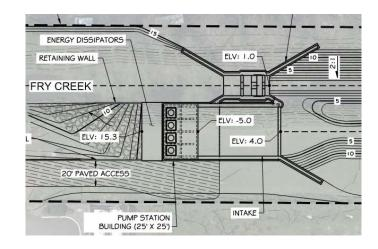


Current Activity & Look Ahead

- 1. Final Pre-Construction Activity
 - Right-of-Way Acquisition Funded, underway.
 - Design Associated with Alignment Revision Funded, 2020 Q4 – 2021 Q2.
 - Subtask: Coordinating accreditation strategy with FEMA.
 - Update estimate of central segment construction costs.

2. Pivot to Implementation & Construction Financing

- Fry Creek Pump Station priority Leveraging OCB dollars to pursue \$10.8 million in EDA and BRIC funding.
- Contracting with grant-writer (The Beckett Group) and "light" project manager (HDR) for ownership group administrative assistance and review.
- 2021-2023 biennium will see aggressive pursuit of blended funding to finance construction.
- Goal is full construction financing in this biennium.





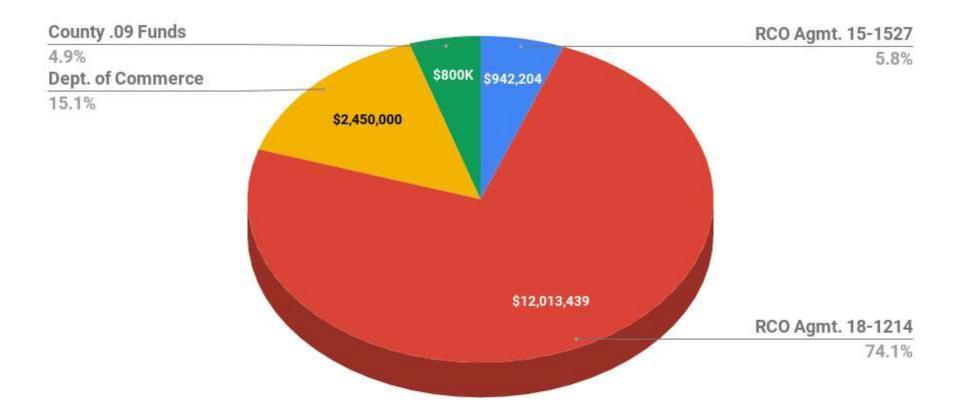
Funding Puzzle

The project's funding strategy includes heavy blending of federal, state, county, and city sources. OCB has been the core funding to allow leveraging of other funding sources and commitments, and it is key to current effort to secure a major federal funding commitment.

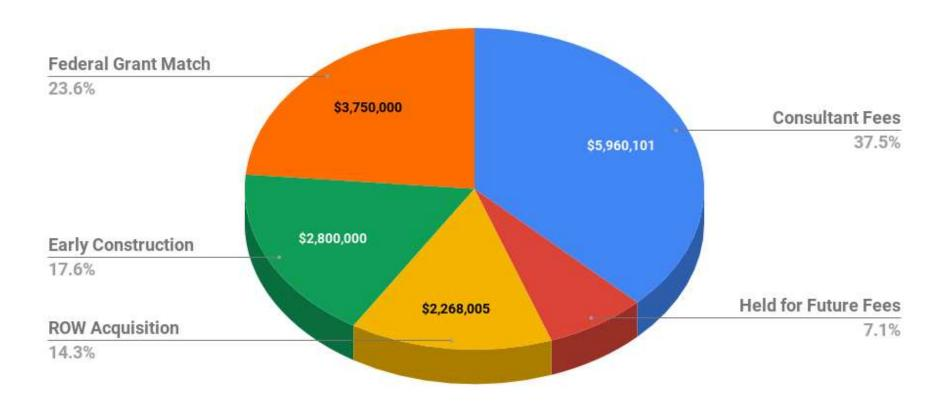


| RCO Agreement #15-1527 | State | Flood Authority | Surveying, Analysis, Design, Permitting | Completed | \$ 942,204 |
|--------------------------|---------|-----------------------------|---|-------------------------|------------------|
| RCO Agreement #18-1214 | State | OCB, Flood Authority | Design, Permitting, Prop. Acquisition, Early Construction | Obligated, In Use | \$ 12,013,439 |
| Commerce Agreement | State | Dept. of Commerce | Design, Permitting | Obligated, In Use | \$ 2,450,000 |
| GH County Agreement #1 | County | .09 Distressed County Funds | Property Acquisition | Obligated, In Use | \$ 500,000 |
| GH County Agreement #2 | County | .09 Distressed County Funds | Railroad Improvements | Obligated | \$ 300,000 |
| FEMA AA Grant | Federal | FEMA AA | Benefit-Cost Analysis | Application Submitted | \$ 150,000 |
| Economic Dev. Authority | Federal | FEMA DR-4418 | Construction - Fry Creek Pump Station | Application Submitted | \$ 10,874,545 |
| FY 2020 BRIC Application | Federal | FEMA | Construction - Fry Creek Pump Station | Application In Progress | \$ 10,874,545 |
| 2021-2023 State Requests | State | OCB, Other Programs TBD | Construction - Levee Structure Contract 1 | Planned Request | \$ 21,400,000 |
| 2021-2023 Fed. Requests | Federal | Programs TBD | Construction - Levee Structure Contract 2 | Planned Request | \$ 32,500,000 |
| USDA Loan | City | Aberdeen Stormwater Utility | Stormwater Utility Pump Stations | Planned 2021 | \$ 18,500,000 |
| USDA Loan | City | Hoquiam Stormwater Utility | Stormwater Utility Pump Stations | Planned 2021 | \$ 4,700,000 |

Current Financing - \$16,205,643

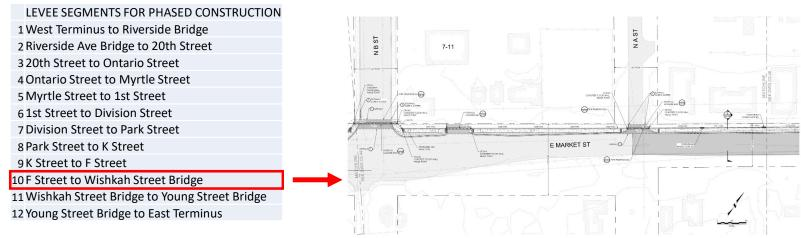


Current Expenses - \$15,905,643



21-23 Biennium & Beyond

- 1. Phased Construction as Funding Allows
 - 2021-2023 OCB request of up to \$21.4 million for phased construction and leveraging federal requests—project is ready for total construction funding of \$54 million to be spent starting in 2021 if funds are available.
 - Maintain scalability for phased construction contracts to fit available budgets.



 Levee Certification & Letter of Map Revision (LOMR) → Protected Areas Change from SFHA to Zone X

North Shore Levee West Segment





- Continuation of North Shore Levee to west side of Hoquiam River.
- CLOMR submitted and under review.
- \$4 million needed for final design and ROW in 2021-2023.

Thank You / Questions



Chehalis Basin Strategy



Kris Koski, PE
City Engineer
City of Aberdeen
(360) 537-3218

cityengineer@aberdeenwa.gov

EMPLOYMENT IMPACTS

Grays Harbor County (pop. 75,061) is one of the most economically disadvantaged communities in Washington State. Aberdeen and Hoquiam (total pop. 25,411) are the economic and employment center of the County with:

- Current employment: 13,660
- Current businesses: 994

In the last four years, Aberdeen and Hoquiam have <u>lost 842 jobs</u>. Flooding, high flood insurance rates, and floodplain building code restrictions add risk and costs to living and working in the community. The project will eliminate these barriers by removing over 3,100 properties from FEMA's mapped Special Flood Hazard Area. The project is estimated to <u>create or maintain 1.000 jobs</u> through direct construction and the removal of investment hurdles, significantly bolstering the economy of Grays Harbor County and Washington's Central Coast.

*Job creation numbers are based on data from prior Federal infrastructure stimulus data provided by the President's Council of Economic Adviser.

The Cities of Aberdeen and Hoquiam experience regular flooding due to winter storms and coastal storm surges. Residents and businesses are burdened with expensive flood insurance and building code restrictions required by FEMA and the National Flood Insurance Program. The North Shore Levee project (construction \$78M), will add 6.2 miles of accredited levee across the two cities, providing critical coastal flood protection and removing over 3,100 properties from FEMA's mapped Special Flood Hazard Area. The project will build resiliency in the face of future flood events and climate change, retaining existing businesses, jobs, and residents which have been on the decline in the community.





This project will:

- ⇒ Protect 3,100 properties
- > Protect 994 businesses
- ⇒ Maintain <u>842</u> jobs
- Create 100-400 new jobs

The levee will remove \$1.2M in annual flood insurance premiums from a community with regular, disruptive flooding but a low rate of claimable losses. Over the last 40 years, despite recurring floods, less than \$4M in total insurance claims have been paid out to the community.