


The meeting will begin shortly

- Please keep your microphone **muted** unless speaking
- Webcam is optional









Resource Damage Assessment Committee Meeting

Geoff Baran

January 8, 2025



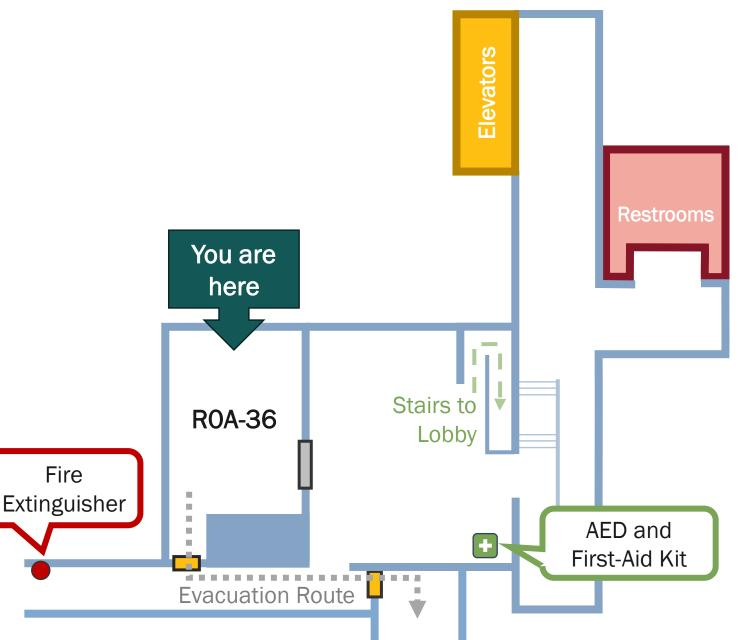
Welcome to MS Teams

- Webcam is optional
- Please mute your microphone to reduce background noise
- For immediate questions or comments, please raise your hand
- Please use the chat function



Ecology Building

- We are in ROA-36
- **Restrooms** are located across the atrium, through the hallway, on the right
- Fire Extinguisher is down the hall on the righthand side
- First-Aid Kit and AED is in the atrium
- In the event of an evacuation, our exit door is in the hallway, up the stairs to the field





Ecology NRDA Team



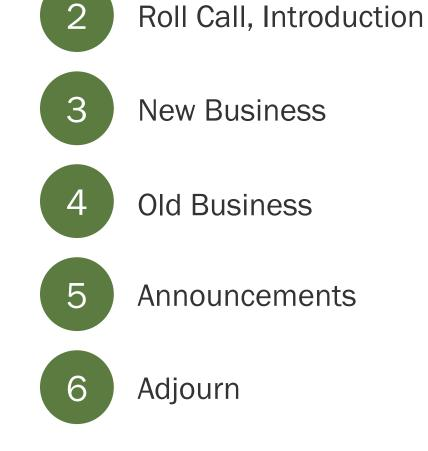
Geoff Baran Committee Chair *Host, facilitator*



Josh Weide Committee Executive Director Note taker, moderator

Table of Contents

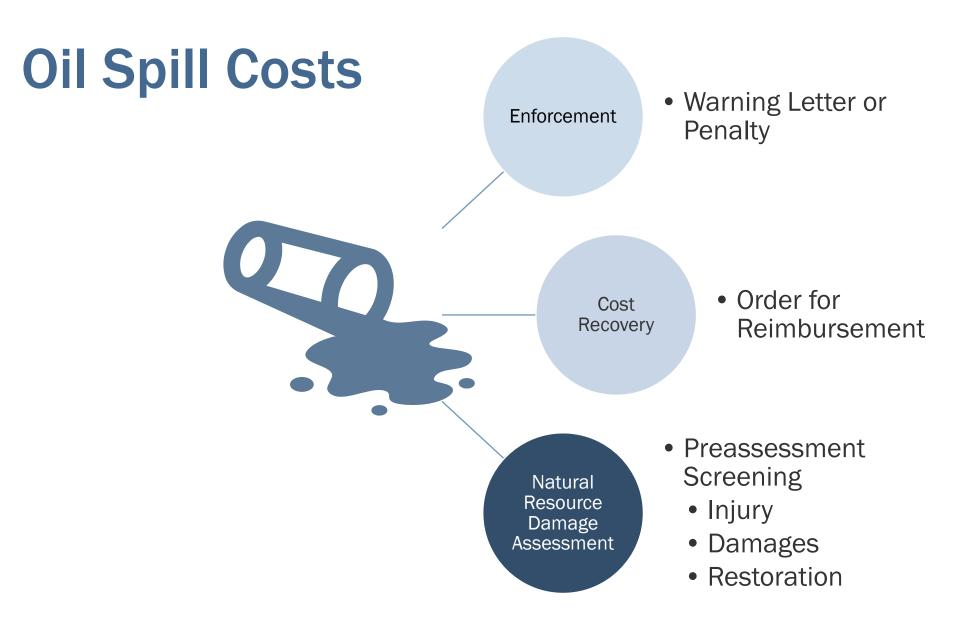




1

Roll Call and Introductions







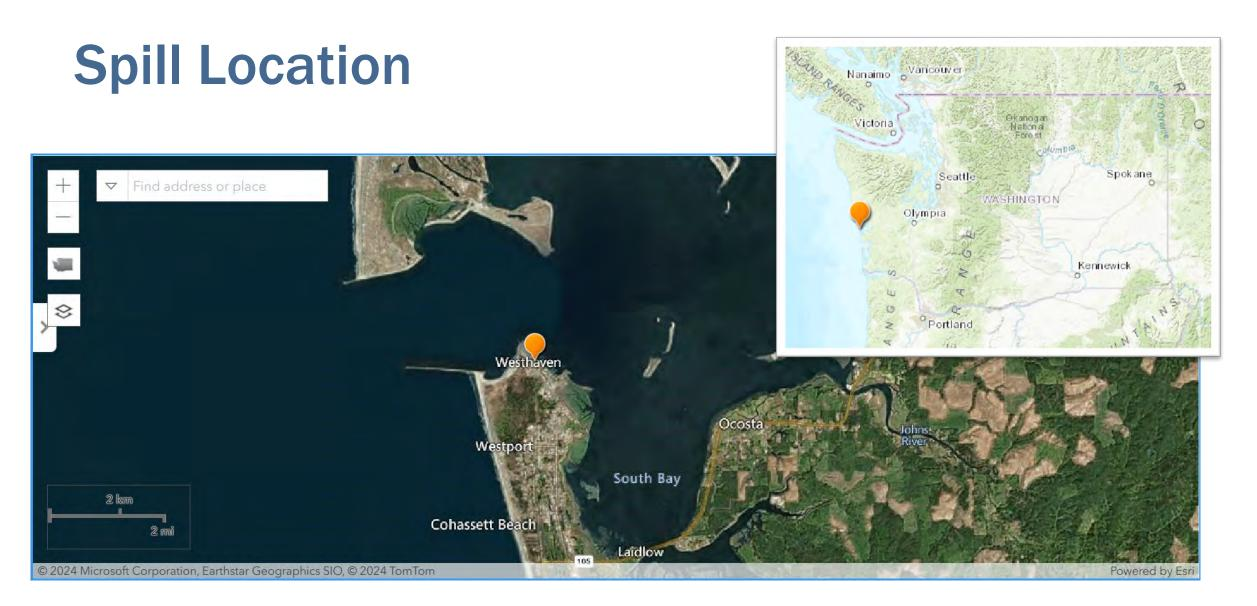
New Business

Preassessment Screenings

- ERTS #734831 FV Shirley R Diesel Spill to Westport Marina
- ERTS #735553 Alpha Transport Gasoline Tanker Spill
- ERTS #735368 PC *Nautilus*, Bilge Discharge Diesel Spill, Bremerton Marina



FV Shirley R Diesel Spill to Westport Marina November 5, 2024 Grays Harbor County









Network: Nov 5, 2024 at 12:34:05 PST Local: Nov 5, 2024 at 12:34:05 PST H46° 54' 21.850", W 124° 6' 21.068" Westport WA 98520 United States

GALLANTLA

18-1549

Network; Nov 6, 2024 at 10:39:18 PST Local: Nov 6, 2024 at 10:39:18 PST N 46° 54' 21.379", W 124° 6' 21.864" Westport WA United States Westhaven Cove



Preassessment Screening

- Are the damages quantifiable at a reasonable cost?
- Is restoration or enhancement technically feasible?

Incident Information

- Estimated spill to water volume:
 - 75 gallons
- Oil Type
 - Diesel fuel
- Geographic Extent of Impacts
 - Westhaven Cove
- Volume of oil recovered within the first 24 hours:
 - None



Alpha Transport Gasoline Tanker Spill December 7, 2024 Kittitas County





Network:Dec 9, 2024 at 2:19:29 PM PST Local:Dec 9, 2024 at 2:19:29 PM PST N 47° 20' 13.729", W 121° 21' 16.609" 43° NE WA Easton

> Altitude:745,3meter-Speed:0.2km/h

Network Dec 9, 2024 at 2:58:21 PM PST Local Dec 9, 2024 at 2:58:21 PM PST N 47° 20' 22:853", W 121° 21' 14:461" I-90 E Easton WA 98925 United States



Network:Dec 22, 2024 at 12:03:40 PM PST Local:Dec 22, 2024 at 12:03:40 PM PST N 47° 20' 21.409", W 121° 21' 12.599" I-90 E Easton WA 98925 United States



Preassessment Screening

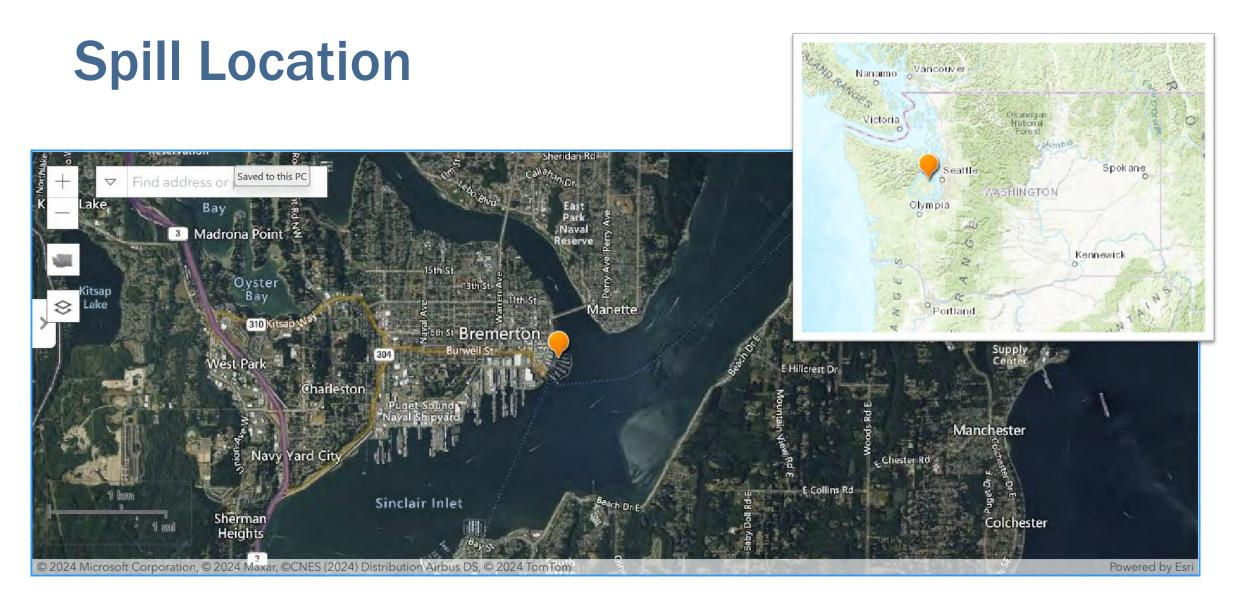
- Are the damages quantifiable at a reasonable cost?
- Is restoration or enhancement technically feasible?


Incident Information

- Estimated spill to water volume:
 - Yet-to-be-determined
- Oil Type
 - Gasoline
- Geographic Extent of Impacts
 - Keechelus Lake
- Volume of oil recovered within the first 24 hours:
 - 1,307 gallons




PC Nautilus, Bilge Discharge Diesel Spill, Bremerton Marina November 26, 2024 Kitsap County













Preassessment Screening

- Are the damages quantifiable at a reasonable cost?
- Is restoration or enhancement technically feasible?

Incident Information

- Estimated spill to water volume:
 - 110 gallons
- Oil Type
 - Diesel fuel
- Geographic Extent of Impacts
 - Sinclair Inlet
- Volume of oil recovered within the first 24 hours:
 - None



Old Business

Approval of Minutes

• Regular Meeting, December 11, 2024

Open Case Updates

- ERTS #716940 FV Aleutian Isle, sinking & oil spill 08/13/2022 San Juan County
- ERTS #727283 Olympic Pipeline Gasoline Spill
 12/10/2023 Skagit County



Announcements

• Next meeting Wednesday, February 12, 2025 Room ROA-36 (and Teams)



Meeting Adjourned

Geoff Baran Washington State Department of Ecology 360-790-9725 <u>Geoff.Baran@ecy.wa.gov</u>