

#### Coeur d'Alene Tribe Brownfields Response Program

May 30, 2019

By Tiffany Allgood

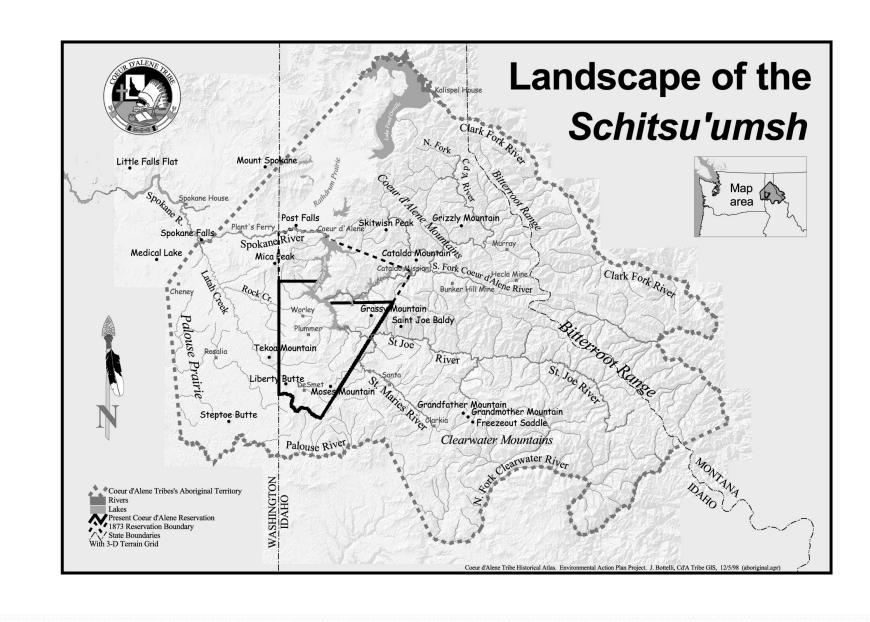
Natural Resources Department
Environmental Programs Office

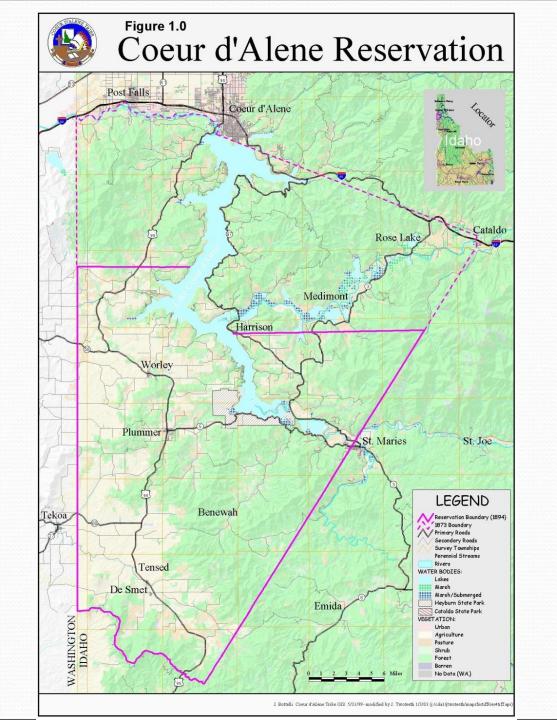
#### **Presentation Outline**

- Brief background on the Coeur d'Alene Tribe
- Overview of the Tribe's Natural Resources Department and Environmental Programs Office
- Why the Tribe began a Brownfields Response Program
- What we have done so far in our Tribal Response Program
- Site-specific work at the Old Tensed Town Landfill
- What we are planning to do
- Challenges
- Contact information

#### Coeur d'Alene Tribe Background

- The Coeur d'Alene Reservation is approximately 334,000 acres, not including Tribal submerged lands
- Aboriginal territory = more than 5 million acres
- 6,760 residents according to the 2010 Census
- Tribal enrollment is ~2501 and growing
- Tribe relies on forestry, agriculture, gaming, etc. in the current economy
- Tribe continues traditional activities such as fishing, hunting and gathering foods and medicine





#### Coeur d'Alene Lake



#### **Tribal Natural Resources Department**

- In 1992, the Tribal Natural Resources
   Department was established as a stand-alone
   Department
- 7 programs in the NR Department: Air Quality, Environmental Programs Office, Fisheries, Forestry/Fire, Land Services, Pesticides Circuit Rider, and Wildlife

### **Environmental Programs Office**

- 5 staff people in EPO
- The Environmental Programs Office was established in 1997 as a one-person program with EPA General Assistance Program grant funds to develop a Tribal environmental list of concerns and an environmental action plan
- EPO currently does environmental planning, environmental health and special env. projects
- Almost all funding for EPO has come from federal sources

#### Why Did We Begin a BF Program?

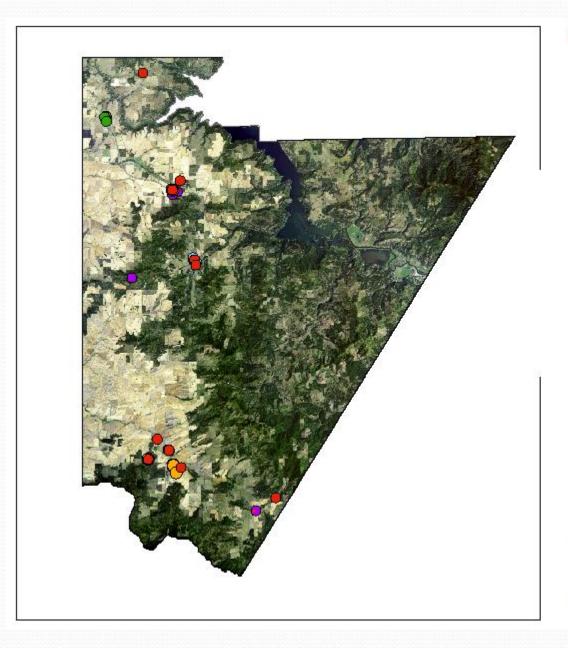
- Aware of several potentially contaminated sites from previous solid waste assessments
- One site in particular was going to be worked on by our Forestry Program
- Want to make sure that this and all areas are safe for people, animals, plants and for all of the Tribe's resources to be clean and available for traditional Tribal uses

### Steps To Begin BF Program

- Contacted EPA for information on Brownfields funding
- Happened to be very shortly before the BF Response Program funding application was due
- Researched 128(a) Program
- Completed and submitted funding application to EPA in Spring 2016
- Started working on the Program in October 2016

#### What We Have Done So Far

- Hired outside assistance in a competitive process (Alta Science and Engineering – formerly TerraGraphics) which took about 6 months
- Developed a list of all potentially contaminated sites on the Reservation – 30 sites
- Screened list for potentially BF eligible sites 22 sites and collected information on these sites
- Visited most of the sites on the list with a small group of Tribal staff and Alta and collected GPS coordinates



#### Potential Brownfields Sites







#### Legend

Global List of Potential Brownfields Sites

Air Regulation Sites

Landfills and Dump Sites

Agricultural Sites

RCRA Sites

Reservation Boundary

sciences accuracy of the stateages in the spin of the analysis. The internation believed accurates and reasonable efforts have been made to means the accura of the resp. However, the Coear of Alene Tribe expressly disclaims responsibility for damages or inhallity that may after from use of this resp. This product is the property of the Coear of Alene Tribe and its use is thereby restricted.

Map Produced by Cosar d'Alema Tithe GIS on 12/1/2017

Name: GIS-SHD/Cosar/Mellands Group/Manh, 26/7; C-MSManh, 2017; repa.mel
For Information on this map on other maps plaines cotacts as a gister objections—as one
COMPIDENTIAL AND PROPRIET MAY. UNAUTHORIZED LISE PROHISTED

0 5 10

#### What We Have Done So Far

- Posted a public record on the Tribe's website (and revised it at least annually)
- Identified 3 potential high-priority sites to choose from to conduct initial site specific work on
- Developed and held two internal Tribal Brownfields
   Advisory Group meeting to discuss the Brownfields
   Program and the 3 sites (December 2017 and March 2019)
- Held a Tribal community Brownfields Meeting in March 2019

#### What We Have Done So Far

- Started To:
  - Develop screening levels for soil, water and air to assist with our sampling and also with potentially setting clean-up levels
  - Compile information on other tribes' and other entities' Response Programs to help inform our program's Standard Operating Procedures
  - Develop a Tribal BF Outreach Plan
  - Coordinate with other governments on BF work

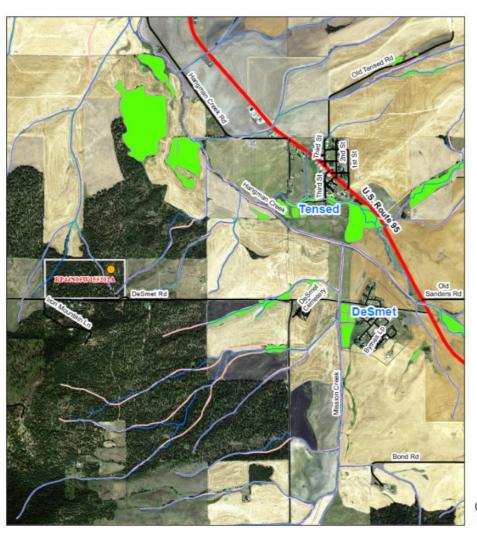
## Site-Specific Work

Old Tensed Town Landfill

#### **Old Tensed Landfill**

- Approximately 20 acres
- Opened about 1969
- Closed in late 1980's/early 1990's
- Land is a Tribal Trust property
- Comingled contamination likely
- Volume and contents unknown
- Potential impacts to groundwater and surface water
- EPA Brownfields eligible

#### Old Tensed Town Landfill







#### Tensed Landfill site in DeSmet



#### Legend

Landfill site

— NHD Current Streams

Palustrine Riverine

--- Gravel Road

Primary Road
Parcel Boundary

47.150626 , -116.970134 47° 9' 4.9212" N , 116° 57' 4.0644" W Parcel ID RP44N05W155201A

The information depicted on this map is the result of digital enables performed on a distinct consoling of information from a widely of government level of smalles account. The accounty of the information proceeded is hinded to the biblished accounty of the distinction of the climation of the complex. The information biblished account of the distinction of the climation of the climation of the other map. However, the Court of Advice Tibe acquiring distinction suppossible for climation and the climatic distinction of the climation of the c

Map Produced by Cover d'Airna Tribe 08 on 12/1/2017
File Name: 08-8/10/ Catalytectands Group/factor), 2017 CAHMarch, 2017 (resp. mol. Fair Information on this map or other maps please contact us at gashing/point/fac-ran gev
CONFIDENTIAL AND PROPRETARY. UNAUTHORIZED USE PROHIBITED




Figure 2: Site Location Map



# **Moose in Farm Fields**

This is an area that is near the Old Tensed Town Landfill









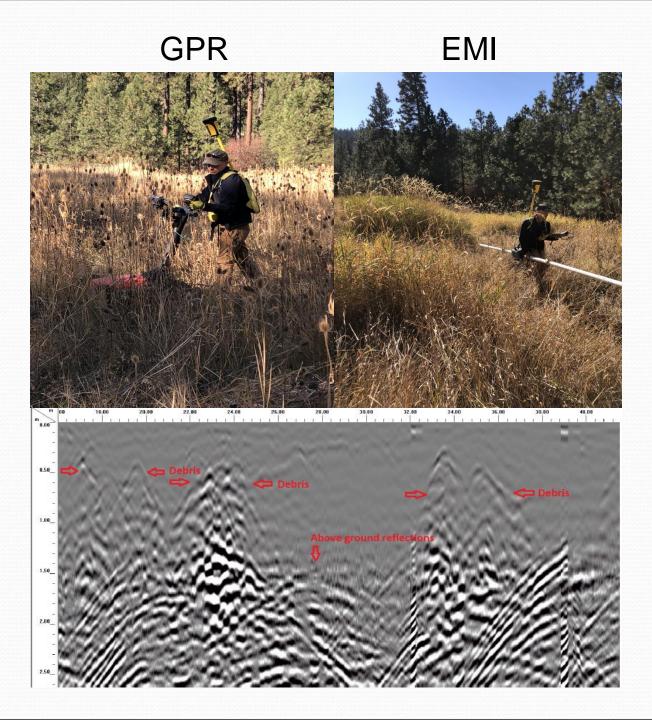
**DeSmet Illegal Dumpsite – before clean-up** 

DeSmet Illegal
Dumpsite – after
clean-up in 2006

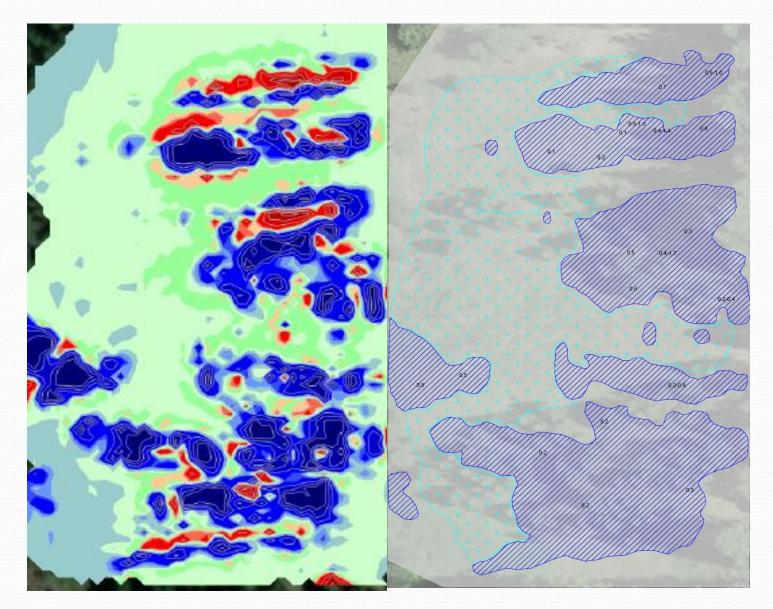


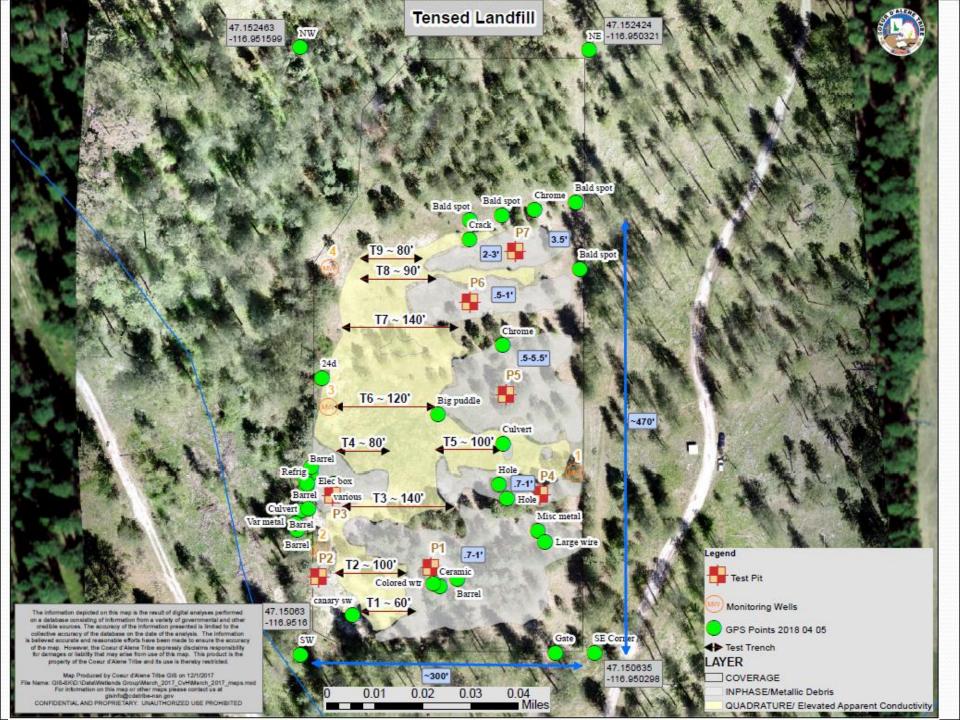
#### **Old Tensed Town Landfill**

- Completed and submitted a Region 10 Site Eligibility Worksheet for a Phase I Environmental Site
   Assessment (ESA) for the Old Tensed Town Landfill
- Completed a Phase I ESA report for the Old Tensed Landfill
- Completed a Site-Specific Sampling Plan (SSAP) for conducting a geophysical assessment at the site
- Conducted the assessment, completed the report and used it to develop the sampling plan for the Phase II ESA



EMI GPR





#### **Old Tensed Town Landfill**

- Recommended that the Tribe conduct a Phase II ESA (sampling), and the Tribe approved
- Submitted a Region 10 Site Eligibility
   Worksheet for a Phase II Environmental Site
   Assessment at the Old Tensed Town Landfill to EPA
- Submitted a draft of Quality Assurance
   Project Plan (QAPP) and Health and Safety
   Plan (HASP) to EPA for the Phase II ESA

#### **Old Tensed Town Landfill**

- Obtained concurrence from the Tribe's
   Historic Preservation Officer on the sampling plan
- Completed Endangered Species Act compliance with EPA through ACOE for Phase II sampling
- Entered data into EPA's ACRES website for the Phase I ESA

### What We Are Planning to Do

- Obtain permission from EPA to conduct the Phase II ESA at the Old Tensed Town Landfill
- Complete the Phase II ESA at the Old Tensed Landfill
- Continue to learn about the BF Program from EPA and others and apply it to our program

### What We Are Planning to Do

- Continue to look at our BF list for new sites to conduct Environmental Site Assessments on
- Add new sites if needed
- Continue to conduct Phase I ESA's on new sites
- If needed, conduct long-term monitoring, mitigation and/or clean-up

#### What We Are Planning to Do

- Continue to update our public record and update our site data into ACRES
- Continue to hold public meetings to obtain input and information
- Continue to hold internal Brownfields
   Advisory Group meetings
- Continue to build program capacity

### Challenges

- Learning a new EPA program and understanding its potential
- The time it takes to get a new program up and running
- Determining what is needed to support the program
- The time it takes to get approvals internally at the Tribe added to the time to get EPA approvals

#### Comments, questions, suggestions, discussion?

- You can find a link to the Tribe's Brownfields public record on the Tribe's website at <a href="https://www.cdatribe-nsn.gov/natural-resources/environmental-program/">https://www.cdatribe-nsn.gov/natural-resources/environmental-program/</a>
- I can be reached at (208) 686-8802 or at tallgood@cdatribe-nsn.gov
- Thank you for your time today.